



MEASURE M2 QUARTERLY PROGRESS REPORT

Third Quarter of Fiscal Year 2022 – 23 January 1, 2023 through March 31, 2023

Third Quarter Highlights:

- Freeway Projects
- Streets and Roads
- Environmental Cleanup & Water Quality
- Freeway Mitigation Program
- Finance Matters
- Program Management Office
- Summary





SUMMARY

On November 7, 2006, Orange County voters, by a margin of nearly 70 percent, approved the Renewed Measure M Transportation Investment Plan (Plan) for the Measure M2 (M2) one-half cent sales tax for transportation improvements. Voters originally endorsed Measure M in 1990 with a sunset in 2011. The renewal of Measure M continues the investment of local tax dollars in Orange County's transportation infrastructure for another 30 years to 2041.

As required by Ordinance No. 3 (M2 Ordinance), a quarterly report covering activities from January 1, 2023, through March 31, 2023, is provided to update progress in implementing the Plan. On September 25, 2017, the Board of Directors (Board) approved externally rebranding M2 as OC Go to promote Orange County Transportation Authority's (OCTA) Measure M awareness and to avoid confusion with Measure M in Los Angeles County.

To be cost-effective and to facilitate accessibility and transparency of information to stakeholders and the public, M2 progress reports are available on the OCTA website. Hard copies are mailed upon request.



The cover photo shows the newly improved Anaheim Canyon Metrolink station. The improvements included new amenities such as benches, shade structures, and ticket vending machines, improvements to existing at-grade crossings, a new station platform and extension of an existing platform, and a new second station track to allow more than one train to serve the station. The project was completed in January 2023.



TABLE OF CONTENTS

Section	Project	Page
Project Schedules		<u>i</u>
M2 Delivery Risk Update		1
Next 10 Delivery Plan Update		<u>3</u>
Freeway Program (Projects A-N)		<u>8</u>
Interstate 5 (I-5) Projects	[A-D]	<u>8</u>
State Route 22 (SR-22) Projects	[E]	<u>12</u>
State Route 55 (SR-55) Projects	[F]	<u>12</u>
State Route 57 (SR-57) Projects	[G]	<u>13</u>
State Route 91 (SR-91) Projects	[H-J]	<u>15</u>
Interstate 405 (I-405) Projects	[K-L]	<u>18</u>
Interstate 605 (I-605) Projects	[M]	<u>19</u>
Freeway Service Patrol	[N]	<u>20</u>
Streets and Roads Programs (Projects O, P and Q)		<u>21</u>
Regional Capacity Program and OC Bridges Railroad Program	[O]	<u>21</u>
Regional Traffic Signal Synchronization Program	[P]	<u>23</u>
Local Fair Share Program	[Q]	<u>25</u>
Transit Programs (Projects R, S, T, U, V and W)		<u>26</u>
High Frequency Metrolink Service	[R]	<u>26</u>
Transit Extensions to Metrolink	[S]	<u>30</u>
Metrolink Gateways	[T]	<u>32</u>
Expand Mobility Choices for Seniors and Persons with Disabilities	[U]	<u>32</u>
Community Based Transit/Circulators	[V]	<u>34</u>
Safe Transit Stops	[W]	<u>35</u>
Environmental Programs (Project X and Freeway Mitigation Program)		<u>36</u>
Environmental Cleanup	[X]	<u>36</u>
Freeway Mitigation Program (part of Projects A - M)		<u>36</u>
Program Management Office		<u>40</u>
M2 Financing and Schedule of Funding		<u>43</u>
Local Fair Share - M2 Funding by Agency		<u>51</u>
Capital Action Plan - Capital Project Status		<u>53</u>
Common Abbreviations		<u>59</u>















Conceptual

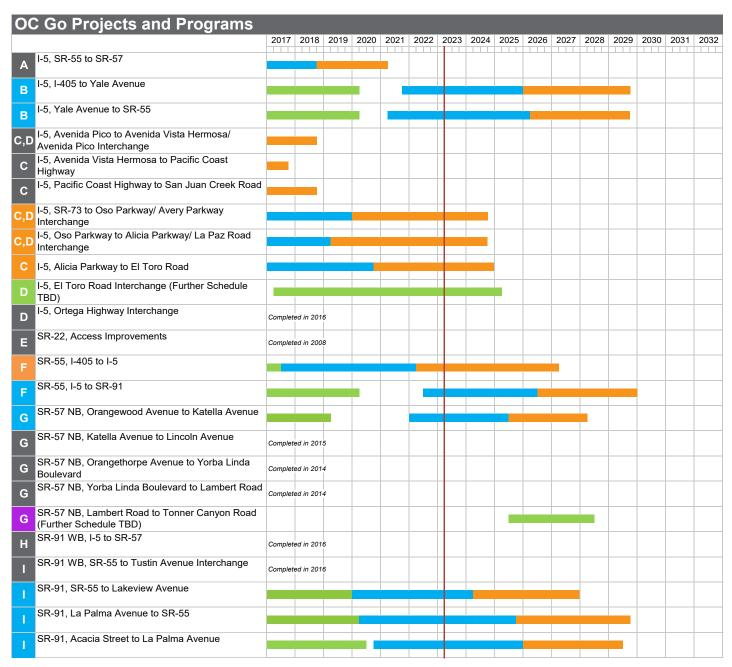
Environmental

Design, Advertise, & Award

Design-Build

Construction

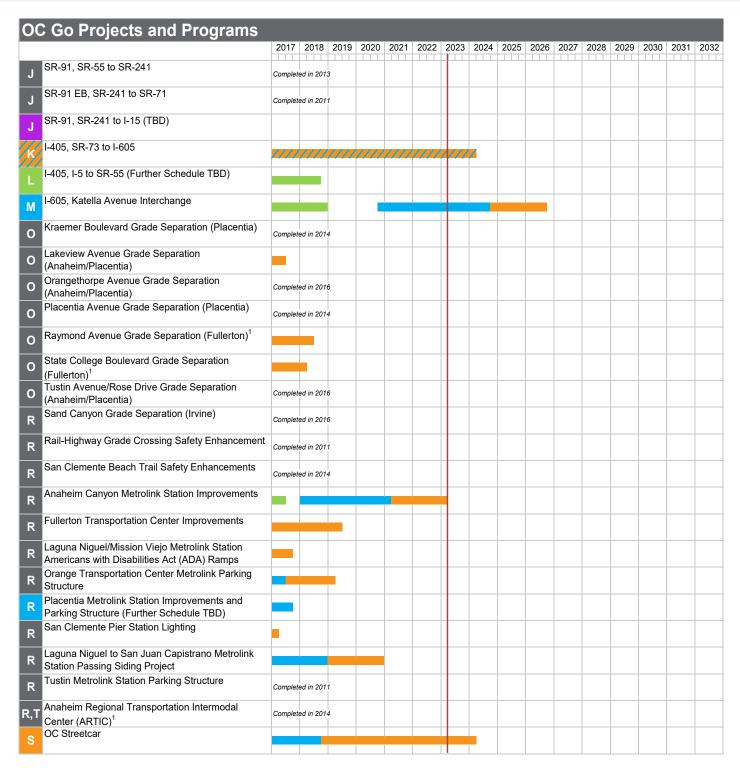
Complete



Project schedules are based on phase start dates. Shown schedules are subject to change.

For full project schedules, see https://octa.net/programs-projects/programs/oc-go-measure-m/

¹ Projects managed by local agencies



Project schedules are based on phase start dates. Shown schedules are subject to change.

For full project schedules, see https://octa.net/programs-projects/programs/oc-go-measure-m/

¹ Projects managed by local agencies



M2 DELIVERY RISK UPDATE ▼

This section discusses the risks and challenges related to Measure M2 and the updated Next 10 Delivery Plan (Next 10 Plan) that the M2 Program Management Office (PMO) is monitoring with associated explanations and proposed actions.

Delivery Risk		Explanation	Proposed Action	
Fina	Financial			
1		While the 2022 M2 revenue forecast is higher, 19 years of M2 delivery remain and fluctuations in economic conditions may affect future revenue projections.	Staff will continue to monitor sales tax revenue receipts to ensure that M2 is delivered as promised to voters.	
2	Reduced external funding opportunities for the M2 freeway program.	State and federal priorities continue to shift and favor projects that reduce automobile travel, which could affect access to currently programmed as well as future external funding opportunities for the M2 freeway projects.	Current external funding commitments are assumed in the M2 cash flow for the 2022 Next 10 Plan, but prospects of future revenues for highway projects are low.	
3	Potential for an environment of increasing cost for M2 capital projects.	The fall 2022 update of the Next 10 Plan Market Conditions Forecast and Risk Analysis reflects a high inflationary environment in 2023 and 2024. This is driven by inflation, increases in construction wages, and building materials.	To further protect against potential cost increases in the M2 freeway program, 11 percent program level expense line items have been incorporated in the 2022 M2 cash flow for an economic uncertainty allowance. The Next 10 Plan Market Conditions Forecast and Risk Analysis report is updated biannually and provides a three-year look ahead. OCTA will continue to monitor bid results and market conditions affecting project costs.	
4	Inability to scale the M2 Freeway Program to available revenue and still deliver the M2 commitments.	The M2 Freeway Program includes set project scopes leaving limited flexibility in what is delivered.	OCTA will work closely with the California Department of Transportation (Caltrans) to apply value engineering strategies on projects to manage costs.	



De	ivery Risk	Explanation	Proposed Action
5	Schedule and scope changes on capital projects that impact delivery and project costs.		
6	Increase Southern California Regional Rail Authority (Metrolink) train service as an alternative to driving within the limits of available revenue.	behavior, which affects ridership and revenue. Operational cost of Metrolink service continues to grow as the system ages, track-sharing arrangements with BNSF Railway	Relief Supplemental Appropriations Act, and Infrastructure Investment and Jobs Act) has helped alleviate some near-term financial concerns. OCTA will continue to work closely with Metrolink and member agencies to ensure cost increases are minimized, while continuing to seek external
Re	source		
7	Substantial work underway in the region has resulted in significant demand for professional and skilled labor which may impact delivery given the volume of the M2 capital program.	the Next 10 Plan Market Conditions Forecast and	
8	New operational responsibilities with the OC Streetcar.	· •	To ensure the success of the OC Streetcar, OCTA hired a streetcar operations manager with proven start-up experience to oversee start-up and daily operations. A contractor with extensive experience in operations of rail systems was selected to handle the startup and revenue operation phases.



Deli	ivery Risk	Explanation	Proposed Action
Clin	Climate		
9	Climate-related hazards could affect M2 investments.	OCTA has experienced hazards affecting M2 investments. Recent events include the 2022 Coastal Fire which impacted the M2 Environmental Mitigation Program (EMP) Pacific Horizon Preserve, and the tidal events, ocean currents and waves, and storm surges which continue to affect railroad track stabilization in San Clemente.	Plans (FMP) for the seven properties purchased as part of the M2 Freeway EMP. Additionally, on October 3, 2022, the Board adopted a resolution to authorize OCTA to take all necessary actions to address the emergency need for railroad track
Reg	julatory		
10	Changing federal and state directives could affect M2 freeway project approvals.	Current state planning and project approval policies place great emphasis on reducing travel by automobile and encourage project alternatives that promote short trips where possible, travel by transit, bicycling or walking, and use of zero-emission vehicles. These requirements will affect the project environmental review process.	would manifest itself, have obtained the necessary approvals. If the approvals require a review or

NEXT 10 DELIVERY PLAN

Contact: Francesca Ching, PMO Manager • (714) 560-5625

On November 14, 2016, the Board approved the Next 10 Plan, providing guidance to staff on the delivery of M2 projects and programs. Annually, staff reviews the Board-adopted commitments in the Next 10 Plan to ensure it remains deliverable with updated revenues and project costs.

On November 14, 2022, the Board adopted the 2022 updated Next 10 Plan, which covers fiscal year (FY) 2022-23 through FY 2031-32. The update incorporated the \$15 billion sales tax revenue forecast, revised project estimate and schedules, as well as the fall market conditions forecast and risk analysis. As a result of OCTA's strategic planning to date, the 2022 Next 10 Plan continues to demonstrate that the Plan remains deliverable.



Next 10 Plan Deliverables

Significant progress continues with projects in and advancing towards construction, as well as regular funding allocations to local jurisdictions through local programs.

1. Deliver 13 freeway improvement projects through construction (Projects A-M).

The M2 Freeway Program is currently made up of 30 projects/project segments. This deliverable includes 13 projects to be delivered through construction by FY 2029-30. The completion of these projects would bring the total number of completed projects to 26, which equates to approximately 87 percent of the M2 Freeway Program. Of the 13 projects to be delivered, five are in construction, and eight are in various stages of design. For more details, see <u>pages i-ii</u> (Project Schedules) and the project updates contained in their respective sections.

2. Prepare remaining freeway improvement projects for delivery (Projects A-M).

The four remaining projects (of the 30 total) are environmentally cleared or on track to be environmentally cleared by 2032, making them shelf-ready for further advancement. The remaining projects include Project D (I-5, EI Toro Road Interchange), Project G (SR-57 northbound from Lambert Road to Tonner Canyon Road), Project J (SR-91 between SR-241 and I-15), and Project L (I-405 between I-5 and SR-55). These projects will continue to be reevaluated for earlier delivery as part of the annual Next 10 Plan review. For more details, see <u>pages i-ii</u> (Project Schedules) and the project updates contained in their respective sections.

3. Provide annual competitive funding opportunities for local jurisdictions to address bottlenecks and gaps in the street system (Project O), synchronize signals (Project P), and continue flexible funding to local jurisdictions to support pavement rehabilitation or other transportation needs as appropriate (Project Q).

As of March 2023, OCTA has awarded approximately \$487.9 million in competitive funding through the Regional Capacity Program (Project O) and Regional Traffic Signal Synchronization Program (Project P) through annual call for projects (call). Additionally, more than \$636.2 million in Local Fair Share (Project Q) funds have been distributed to local jurisdictions.

On August 8, 2022, the Board authorized the 13th call providing up to \$45 million for Project O and Project P in available M2 funds to support local streets and roads improvement projects throughout Orange County. Applications were received on October 20, 2022. Based upon project selection criteria as specified in the Comprehensive Transportation Funding Programs (CTFP) guidelines, projects will be prioritized for Board consideration in April 2023. For more details, see the project updates on page 21.

Upcoming activities:

• Project O and P - Programming recommendations for the 13th call



4. Maintain Metrolink service and complete one rail station improvement project (Project R).

Due to the COVID-19 pandemic, Metrolink implemented temporary service reductions. In April 2022, Metrolink partially restored some service in response to customer feedback and demand for more train trips. The three lines serving Orange County currently operate 45 weekday trains, a 17 percent reduction from the 54 weekday trains operated prior to COVID-19. As ridership continues to recover, Metrolink and OCTA will continue to reassess the service needs in Orange County. For more details, see project updates on page 26.

Within this program, funding is provided for rail corridor and station improvements to accommodate increased passenger train service including station upgrades, parking expansions, and safety enhancements, such as the Anaheim Canyon Metrolink Station Improvement Project, which began construction in May 2021 and was completed in January 2023. For more details, see project updates on page 27.

In September 2021, a failing slope severely degraded the railroad track structure in the City of San Clemente. Emergency repairs were taken between late 2021 and early 2022. However, recent higher tidal events coupled with the movement of an ancient slide have continued to impact the stability of the track, leading to a suspension of passenger rail service in the area. OCTA is collaborating with Metrolink to perform emergency repairs. OCTA obtained a design-builder through the Board-approved emergency resolution to design and construct a ground anchor system to arrest the landslide movement to ensure the stability of the tracks in this area. Future updates to the Next 10 Plan will need to consider the financial implications of the long-term track improvement needs. For more details, see the project updates on page 28.

5. Complete construction, secure vehicles, begin operating the OC Streetcar, and work with local jurisdictions to consider recommendations from planning studies to guide development of future high-quality transit connections (Project S).

OC Streetcar

The 4.15-mile OC Streetcar will serve the Santa Ana Regional Transportation Center (SARTC) through Downtown Santa Ana and the Civic Center to Harbor Boulevard in the City of Garden Grove. Activities this quarter include continued construction of the maintenance and storage facility (MSF) and installation of embedded track on Santa Ana Boulevard. In addition, all eight vehicles are in the final stages of manufacturing. For more details, see the project updates on page 30.

6. Support expanded mobility choices for seniors and persons with disabilities (Project U).

Project U is comprised of three programs: the Senior Mobility Program (SMP), the Senior Non-Emergency Medical Transportation (SNEMT) Program, and the Fare Stabilization Program. Since inception, more than \$115.3 million¹ has been provided to these three programs. The SMP provides funding to participating cities to design and implement transit service that best fits the needs of seniors (60 and above) in their communities. The SNEMT Program provides funding to the County of Orange Office on Aging for senior



transportation to and from medical appointments, dentists, therapies, exercise programs, testing, and other health-related trips at a low cost to the rider than would otherwise be available. For more details, see the program updates on page 32.

¹ Only includes disbursed funds. On October 12, 2020, the Board approved a temporary exception to the SMP guidelines, which allows for OCTA to hold allocations in reserve for agencies with suspended services due to the COVID-19 pandemic. The state lifted the State of Emergency on February 28, 2023, which triggered the 30-day requirement to resume transportation services. All withheld funds will be released with the next bimonthly disbursement.

7. Work with local agencies to maintain successful community circulator projects and potentially provide grant opportunities for expanded or new local transit services (Project V).

Since inception, OCTA has approved 35 projects and ten planning studies totaling approximately \$52 million through four calls. OCTA receives ridership reports from local agencies on a regular basis to monitor the success of awarded services against performance measures adopted by the Board.

Staff continues to work with local agencies through letters of interest requests, workshops, CTFP guidelines revisions, calls, and cooperative agreement amendments to fine-tune this program and facilitate successful project implementation. For more details, see the program updates on page 34.

8. Continue to improve the top 100 busiest transit stops to enhance the customer experience (Project W).

Through three calls, the Board has approved \$3.1 million to improve 122 city-initiated improvement projects at the busiest OCTA transit stops. The program is designed to ease transfers between bus lines and provide improvements such as the installation of bus benches or seating, shelters, improved lighting, and other passenger-related amenities. For more details, see the program updates on page 35.

9. Ensure the ongoing preservation of purchased open space, which provides comprehensive mitigation of the environmental impacts of freeway improvements and higher-value environmental benefits in exchange for streamlined project approvals (Projects A-M).

The M2 freeway EMP includes seven conservation properties (Preserves) totaling more than 1,300 acres and 12 restoration projects covering nearly 350 acres. In 2017, OCTA received biological resource permits after completing a state and federal Natural Community Conservation Plan/Habitat Conservation Plan (Conservation Plan) for the EMP, allowing streamlined project approvals for the M2 freeway improvement projects. The Conservation Plan also includes a streamlined process for coordination of streambed alteration agreements. In 2018, OCTA secured programmatic permits and assurances for federal and state clean water permitting requirements. Receipt of these permits represents the culmination of years of collaboration and support by the Board, environmental community, and regulatory agencies.



OCTA is responsible for conserving and protecting the native habitat and wildlife species on the Preserves. However, beginning in 2020, trail cuts were discovered at the OCTA-owned Pacific Horizon (in the City of Laguna Beach) and Silverado Chaparral (in Silverado Canyon) Preserves. In addition to the newly cut trails, OCTA discovered severed fence lines and damage to native vegetation on the Preserves. These were all associated with work on the power lines by Southern California Edison (SCE). The utility did not seek OCTA's permission prior to getting onto OCTA properties for creating new trails or damaging the fence lines or vegetation. While OCTA recognizes SCE's obligation under state law, OCTA seeks to ensure that the Preserves are not damaged during SCE's performance of its maintenance activities. OCTA and SCE are working towards an agreement to ensure that necessary SCE powerline maintenance activities can occur while also protecting OCTA's investment in the Preserves.

To protect the Preserves in perpetuity, a non-wasting endowment was established. OCTA makes annual deposits of approximately \$2.9 million. As of March 31, 2023, the balance of the endowment was \$23,112,620. While the performance of the endowment fund will affect the timeframe for full funding, current projections indicate that OCTA is still on track to meet the target of \$46.2 million in FY 2027-28. For more details, see the program updates on page 36.

10. Work with the Environmental Cleanup Allocation Committee (ECAC) to develop the next tiers of water quality programs to prevent the flow of trash, pollutants, and debris into waterways from transportation facilities. In addition, focus on improving water quality on a regional scale that encourages partnerships among the local agencies as part of the Environmental Cleanup Program (ECP {Project X}).

In May 2010, the Board approved a two-tier approach to funding Project X. Tier 1 consists of funding equipment purchases and upgrades to existing catch basins and related best management practices, such as screens and other low-flow diversion devices. Tier 2 consists of funding regional, potentially multi-jurisdictional, and capital-intensive projects. Since 2011, the Board has awarded over \$33 million in funding for 212 Tier 1 projects through 11 calls and \$27.9 million for 22 Tier 2 projects through two calls.

On February 13, 2023, the Board authorized the 13th Tier 1 call, providing up to \$3 million in available M2 funds to support projects that protect beaches and waterways throughout Orange County. Applications are due on April 27, 2023, with programming recommendations anticipated in summer 2023. Staff continues to analyze revenues for future calls and anticipates a Tier 2 call in late 2023. For more details, see the program updates on page 36.

Upcoming activities:

• Project X – Programming recommendations for 13th Tier 1 call



PROJECT A

INTERSTATE 5 (I-5) PROJECTS

Segment: I-5, SR-55 to SR-57
Status: Project Complete

Contact: Rose Casey, Capital Projects • (714) 560-5729



Summary: This project added a second high-occupancy vehicle (HOV) lane (approximately three miles) in both directions along I-5 between SR-55 and SR-57 in the City of Santa Ana. The final Environmental Document (ED) and Project Report (PR) were approved on April 27, 2015. Construction began on December 27, 2019, and the improvements opened to traffic on August 24, 2020. The project was officially completed three months ahead of schedule on January 6, 2021, and plant establishment was completed on May 24, 2021.

PROJECT B

I-5, I-405 to SR-55 is one project broken into two segments. The final ED and PR were approved on January 7, 2020.

Segment: I-5, I-405 to Yale Avenue


Status: Design Phase Underway – 50 Percent Complete Contact: Rose Casey, Capital Projects • (714) 560-5729

Summary: This project will add an additional general purpose lane (approximately 4.5 miles) in both directions of I-5 between I-405 and Yale Avenue, improve interchanges, and replace and add new auxiliary lanes in the City of Irvine. The design of this project was initiated on October 22, 2021. This quarter, the design team continued work on the 65 percent design package and continued surveying and geotechnical activities. In addition, draft utility plans and the utility management matrix continue to be updated to identify existing utilities and potential utility relocations. Coordination regarding the locations of soundwalls, overhead signage, drainage, storm water quality features, staging, and landscaping is ongoing. ROW engineering activities have also been initiated.

Segment: I-5, Yale Avenue to SR-55

Status: Design Phase Underway – 75 Percent Complete Contact: Rose Casey, Capital Projects • (714) 560-5729

Summary: This project will add an additional general purpose lane (approximately 4.5 miles) in both directions of I-5 between Yale Avenue and SR-55, improve interchanges, and replace and add new auxiliary lanes in the cities of Irvine and Tustin. The design of this project was initiated on May 6, 2021. This quarter, the design team continued to address 65 percent design comments from Caltrans and develop the 95 percent design package. Coordination relating to the locations and heights of soundwalls, overhead



signage, landscaping, staging, and drainage is ongoing. In addition, the design consultant continued coordination with Orange County Flood Control District (OCFCD) and Caltrans Safety Review Committee. Due to potential schedule delays during the ROW phase, this project is marked as a cost/schedule risk in the Capital Action Plan (CAP).

PROJECT C AND PART OF PROJECT D

I-5, Avenida Pico to San Juan Creek Road is one project broken into three segments. The final ED and PR were approved on October 26, 2011. All three segments were completed, and the improvements opened to traffic on March 13, 2019.

Segment: I-5, Avenida Pico to Avenida Vista Hermosa/Avenida Pico Interchange

Status: PROJECT COMPLETE

Contact: Rose Casey, Capital Projects • (714) 560-5729

Summary: This project added a carpool lane (approximately 0.7 miles) in both directions of I-5 between Avenida Pico and Avenida Vista Hermosa in the City of San Clemente, included major improvements through reconstruction of the Avenida Pico Interchange (part of Project D), and added bicycle lanes in both directions on Avenida Pico. Construction began on December 22, 2014, and was officially completed on August 23, 2018. Plant establishment was completed in May 2019.

Segment: I-5, Avenida Vista Hermosa to Pacific Coast Highway

Status: PROJECT COMPLETE

Contact: Rose Casey, Capital Projects • (714) 560-5729


Summary: This project added a carpool lane (approximately 2.5 miles) in both directions of I-5 between Avenida Vista Hermosa and Pacific Coast Highway (PCH) in the City of San Clemente and reconstructed on- and off-ramps at Avenida Vista Hermosa and Camino de Estrella. Construction began on July 3, 2014, and was officially completed on July 31, 2017. Plant establishment was completed in May 2018.

Segment: I-5, Pacific Coast Highway to San Juan Creek Road

Status: PROJECT COMPLETE

Contact: Rose Casey, Capital Projects • (714) 560-5729

Summary: This project added a carpool lane (approximately 2.5 miles) in both directions of I-5 between PCH and San Juan Creek Road in the cities of Dana Point, San Clemente, and San Juan Capistrano and reconstructed the on- and off-ramps at PCH/Camino Las Ramblas. Construction began on December 20, 2013, and was officially completed on July 3, 2018. Plant establishment was completed in March 2019.



I-5, SR-73 to El Toro Road is one project broken into three segments. The final ED and PR for all three segments were approved on May 6, 2014.

Segment: I-5, SR-73 to Oso Parkway/Avery Parkway Interchange

Status: Construction Underway – 73 Percent Complete
Contact: Rose Casey, Capital Projects • (714) 560-5729

Summary: This project will add a general purpose lane (approximately 2.2 miles) in both directions of I-5 between Avery Parkway and Oso Parkway and reconstruct the Avery Parkway Interchange (part of Project D) in the cities of Laguna Hills, Laguna Niguel, and Mission Viejo. The construction contract was awarded on December 19, 2019, and construction began on January 15, 2020. This quarter, the contractor constructed abutments and columns for the third and final stage of the Avery Parkway undercrossing bridge. The contractor continued to construct drainage systems, retaining walls in both directions, and guardrail systems throughout the project. The contractor also installed temporary shoring and continued coordination to permanently relocate San Diego Gas and Electric transmission facilities at one of the retaining walls.

Segment: I-5, Oso Parkway to Alicia Parkway/La Paz Road Interchange

Status: Construction Underway – 84 Percent Complete Contact: Rose Casey, Capital Projects • (714) 560-5729

Summary: This project will add a general purpose lane (approximately 2.6 miles) in both directions along I-5 between Oso Parkway and Alicia Parkway and reconstruct the La Paz Road Interchange (part of Project D) in the cities of Laguna Hills and Mission Viejo. The construction contract was awarded on March 5, 2019, and construction began on April 4, 2019. This quarter, the contractor completed bridge work for stage two of the La Paz Road undercrossing bridge, ahead of the planned traffic switch in May 2023. The contractor also installed drainage and median work and continued construction of several retaining walls in both directions of the I-5, and continued placing surface finish on both northbound and southbound widenings of the bridge over Oso Creek. Staff continued coordination of the service contract with Metrolink.

Segment: I-5, Alicia Parkway to El Toro Road

Status: Construction Underway – 58 Percent Complete
Contact: Rose Casey, Capital Projects • (714) 560-5729

Summary: This project will add a general purpose lane in the southbound direction (approximately 1.7 miles) and extend the second HOV lane (approximately one mile) in both directions along I-5 between Alicia Parkway to El Toro Road in the cities of Laguna Hills, Laguna Woods, Lake Forest, and Mission Viejo. The construction contract was awarded on September 23, 2020, and construction began on October 13, 2020. This quarter, the contractor poured bridge decks for the widening over El Toro Road, completed construction of several retaining walls, and continued work on stage one of the Los Alisos Boulevard overcrossing. Staff also continued coordination with SCE for the relocation of existing facilities and with Caltrans on ROW and utility relocations.



PROJECT D

This project will update and improve key I-5 interchanges at Avenida Pico, Ortega Highway, Avery Parkway, La Paz, and El Toro Road. Three interchange improvements at La Paz, Avery Parkway, and Avenida Pico are included and discussed as part of the respective segments in Project C.

Segment: I-5, Ortega Highway Interchange

Status: PROJECT COMPLETE

Contact: Rose Casey, Capital Projects • (714) 560-5729

All a

Summary: This project widened and reconstructed the SR-74 Ortega Highway bridge over I-5 and improved local traffic flow along SR-74 and Del Obispo Street in the City of San Juan Capistrano. The final ED and PR were approved on June 1, 2009. Construction began on September 18, 2012, and all lanes on the new bridge opened to traffic on September 4, 2015. The project was officially completed on January 15, 2016.

Segment: I-5, El Toro Road Interchange
Status: Environmental Phase in Review

Contact: Rose Casey, Capital Projects • (714) 560-5729

Caltrans is the lead for the environmental phase of this project. The project area includes the cities of Laguna Hills, Laguna Woods, and Lake Forest, which are direct stakeholders of the project improvements. The study began in April 2017 and the draft Initial Study/Environmental Assessment was completed in March 2019. The three stakeholder cities were not in consensus on a preferred alternative. and costs identified for the remaining alternatives were significantly higher than the assumed cost in the Next 10 Plan, which created additional challenges. The environmental phase was anticipated to be completed in late 2019; however, without the cities' consensus, OCTA does not support the finalization of the document. OCTA requested Caltrans put completion of the ED on hold until a consultant, retained by OCTA, provides a further assessment of the alternatives to help facilitate reaching an agreement. The three cities reached a consensus to add two new alternatives from the assessment in addition to the two alternatives previously developed as part of the draft ED into the environmental process. On August 8, 2022, the Board approved an amendment to the cooperative agreement with Caltrans to reinitiate the environmental phase incorporating feedback from the cities on the proposed alternatives. This quarter, the project team re-initiated the environmental phase studies and met with the cities to ensure continued coordination in advance of presentations to the OCTA Board, cities, and for the public scoping meetings, which are all tentatively scheduled for early summer 2023. Due to the dependency on acquiring consensus from all three cities, this project is marked as a cost/schedule risk in the CAP.



PROJECT E

STATE ROUTE 22 (SR-22) PROJECTS

Segment: SR-22 Access Improvements

Status: PROJECT COMPLETE

Contact: Rose Casey, Capital Projects • (714) 560-5729

Summary: Completed in 2008, this project made improvements at three key SR-22 interchanges (Brookhurst Street, Euclid Street, and Harbor Boulevard) in the City of Garden Grove to reduce freeway and street congestion. This M2 project was completed early as a "bonus project" provided by the original Measure M (M1).

PROJECT F

STATE ROUTE 55 (SR-55) PROJECTS

Segment: SR-55, I-405 to I-5

Status: Construction Underway – Nine Percent Complete
Contact: Rose Casey, Capital Projects • (714) 560-5729

Summary: This project will add a general purpose lane (approximately four miles) and a second HOV lane (approximately four miles) in both directions between I-405 and I-5 in the cities of Irvine, Santa Ana, and Tustin. Auxiliary lanes will be added and extended in some segments within the project limits. The final ED and PR were approved on August 31, 2017. The construction contract was awarded on May 27, 2022, and construction began on August 10, 2022. This quarter, work continued with roadway and retaining wall excavation, bridge widening, temporary lighting, and drainage. In addition, staff continued coordination with SCE and Caltrans on utility relocations and with the City of Santa Ana on water line relocations. Due to complex ROW activities, this project is marked as a cost/schedule risk in the CAP.

Segment: SR-55, I-5 to SR-91

Status: Design Phase Underway – Ten Percent Complete
Contact: Rose Casey, Capital Projects • (714) 560-5729

Summary: This project studied the addition of a general purpose lane (approximately 2.0 miles) in both directions between I-5 and SR-22 and operational improvements between SR-22 and SR-91 in the cities of Anaheim, Orange, Santa Ana, and Tustin. The project limits span approximately 7.5 miles. The final ED and PR were approved on March 30, 2020. The design of this project was initiated on August 8, 2022. This quarter, the design team continued to work on obtaining permits, performed field survey and worked on geometric design.



PROJECT G

STATE ROUTE 57 (SR-57) PROJECTS

Segment: SR-57 Northbound, Orangewood Avenue to Katella Avenue

Status: Design Phase Underway – 25 Percent Complete Contact: Rose Casey, Capital Projects • (714) 560-5729

Summary: This project studied the addition of a new northbound general purpose lane (approximately one mile) on SR-57 from Orangewood Avenue to Katella Avenue in the cities of Anaheim and Orange. The new northbound general purpose lane will join the completed Project G segments between Katella Avenue and Lambert Road, which opened to traffic in 2014. The final ED and PR were approved on March 29, 2019. The design of this project was initiated on March 28, 2022. This quarter, the design team received and worked on addressing comments on the 35 percent design package. In addition, staff continued coordination with Caltrans, the cities of Anaheim and Orange, OCFCD, and Metrolink. Meetings with the California High Speed Rail Authority and the California Public Utilities Commission were also held to coordinate design progress.

Segment: SR-57 Northbound, Katella Avenue to Lincoln Avenue

Status: PROJECT COMPLETE

Contact: Rose Casey, Capital Projects • (714) 560-5729

Summary: This project increased capacity by adding a new general purpose lane (approximately 2.8 miles) and improved on- and off-ramps and soundwalls on northbound SR-57 between Katella Avenue and Lincoln Avenue in the City of Anaheim. Bridges at Katella Avenue and Douglas Road were also widened in the northbound direction. The final ED was approved on September 30, 2009, and the final PR was approved on November 25, 2009. Construction began on November 17, 2011, and the improvements opened to traffic on November 19, 2014. The project was officially completed on April 21, 2015.

Segment: SR-57 Northbound, Orangethorpe Avenue to Yorba Linda Boulevard

Status: PROJECT COMPLETE

Contact: Rose Casey, Capital Projects • (714) 560-5729

Summary: This project increased capacity by adding a northbound general purpose lane (approximately 2.4 miles) between Orangethorpe Avenue in the City of Placentia to Yorba Linda Boulevard in the City of Fullerton and improved operations with the reconstruction of northbound on- and off-ramps, widening of seven bridges, and the addition of soundwalls. The final ED and PR were approved on November 30, 2007. Construction began on October 26, 2010, and the improvements opened to traffic on April 28, 2014. The project was officially completed on November 6, 2014.



Segment: SR-57 Northbound, Yorba Linda Boulevard to Lambert Road

Status: PROJECT COMPLETE

Contact: Rose Casey, Capital Projects • (714) 560-5729

Summary: This project improved capacity, operations, and traffic flow on SR-57 with the addition of a new northbound general purpose lane (approximately 2.5 miles) between Yorba Linda Boulevard in the City of Fullerton and Lambert Road in the City of Brea. Additional project benefits included on- and off-ramp improvements, the widening and seismic retrofit (as required) of six bridges in the northbound direction, and the addition of soundwalls. Existing lanes and shoulders were also widened to standard widths, enhancing safety for motorists. The final ED and PR were approved on November 30, 2007. Construction began on November 2, 2010, and the improvements opened to traffic on September 23, 2013. The project was officially completed on May 2, 2014.

Segment: SR-57 Northbound, Lambert Road to Tonner Canyon Road

Status: Consultant selected to prepare the Project Study Report-Project Development Support

(PSR-PDS) document

Contact: Rose Casey, Capital Projects • (714) 560-5729

Caltrans previously completed a PSR-PDS document in 2001 to add a northbound **Summary:** truck-climbing lane (approximately 2.5 miles) from Lambert Road to Tonner Canyon Road in the City of Brea. This project requires coordination with Los Angeles County Metropolitan Transportation Authority (LA Metro) on planned improvements or related work across the Orange County/Los Angeles County Line. The mainline project includes interchange and ramp improvements at Lambert Road. Through the SB 1 (Chapter 5, Statutes of 2017) Trade Corridor Enhancement Program, funds were allocated to initiate the construction phase for interchange improvements at Lambert Road, which will complement and serve as a first phase to the freeway improvement project. Construction began in mid-2019. Completion of the interchange is on hold due to repairs needed on the Lambert Road bridge. The project is on hold Phase two, which is the mainline improvement, was initially approved for State Transportation Investment Program (STIP) funding in March 2018 to initiate the environmental phase. However, due to the 2019 STIP reduction, funding was shifted to cover projects already underway. On July 11, 2022, the Board approved a consultant to prepare a new PSR-PDS document due to the changing conditions on SR-57. The consultant is anticipated to begin preparations of the PSR-PDS document in summer 2023. To ensure coordination with other projects planned for construction and to avoid unreasonable impacts to the public, this project is currently scheduled to be constructed beyond the Next 10 Plan timeframe.

PROJECT H

STATE ROUTE 91 (SR-91) PROJECTS

Segment: SR-91 Westbound, I-5 to SR-57

Status: PROJECT COMPLETE

Contact: Rose Casey, Capital Projects • (714) 560-5729

Summary: This project increased capacity by adding a general purpose lane (approximately 4.5 miles) in the westbound direction between the cities of Anaheim and Fullerton and provided operational improvements at on- and off-ramps between Brookhurst Street and State College Boulevard. The final ED was approved on May 20, 2010, and the final PR was approved on June 16, 2010. Construction began on February 6, 2013, and the improvements opened to traffic on March 7, 2016. The project was officially completed on June 23, 2016.

PROJECT I

Segment: SR-91, SR-55 to Tustin Avenue Interchange

Status: PROJECT COMPLETE

Contact: Rose Casey, Capital Projects • (714) 560-5729

Summary: This project improved traffic flow at the SR-55/SR-91 interchange by adding a westbound auxiliary lane (approximately two miles) beginning at northbound SR-55 to the westbound SR-91 connector through the Tustin Avenue interchange in the City of Anaheim. The project reduced weaving congestion in the area and included reconstruction of the westbound side of the Santa Ana River Bridge to accommodate the additional lane. The final ED was approved on May 11, 2011, and the final PR was approved on May 19, 2011. Construction began on November 1, 2013, and the improvements opened to traffic on May 14, 2016. The project was officially completed on July 15, 2016.

SR-91, between SR-57 and SR-55 is one project broken into three segments. To augment the decrease in projected M2 revenues, on September 12, 2016, the Board approved to use 91 Express Lanes excess revenue to fund this project. The final ED and PR were approved on June 22, 2020.

Segment: SR-91, SR-55 to Lakeview Avenue

Status: Design Phase Underway - 93 Percent Complete
Contact: Rose Casey, Capital Projects • (714) 560-5729

Summary: This project will provide westbound operational improvements (approximately 1.4 miles), which includes the realignment of the existing westbound SR-91 on- and off-ramps, the addition of a new on-ramp from the Lakeview Avenue overcrossing bridge to connect directly to southbound SR-55, and construction of a barrier to separate westbound SR-91 from SR-55. With the proposed improvements, the existing Lakeview Avenue overcrossing bridge is anticipated to be replaced with a new bridge. The design



of this project was initiated on March 30, 2020. This quarter, the design team submitted the 100 percent design package to Caltrans for review. In addition, OCTA continued the ROW acquisition process.

Segment: SR-91, La Palma Avenue to SR-55

Status: Design Phase Underway - 66 Percent Complete
Contact: Rose Casey, Capital Projects • (714) 560-5729

Summary: This project will provide an additional eastbound general purpose lane (approximately 2.7 miles), replace the eastbound shoulder, and restore auxiliary lanes as needed throughout the project limits. With the proposed improvements, the existing Kraemer Boulevard and Tustin Avenue overcrossing bridges are anticipated to be replaced with new bridges and the Santa Ana River bridge will be widened. The design of this project was initiated on June 17, 2020. This quarter, the design team continued to address comments on the 65 percent design package and submitted ROW documents for the properties with ROW needs defined.

Status: SR-91, Acacia Street to La Palma Avenue

Design Phase Underway - 80 Percent Complete

Contact: Rose Casey, Capital Projects • (714) 560-5729

Summary: This project will provide westbound operational improvements (approximately 1.7 miles) by adding a fourth general purpose lane along westbound SR-91 from the northbound SR-57 to the westbound SR-91 connector, extending the southbound SR-57 to westbound SR-91 connector auxiliary lane through the State College Boulevard interchange, tying into the existing westbound SR-91 auxiliary lane west of State College Boulevard, and reconfiguring the westbound SR-91 to SR-57 connector to provide dedicated exits to SR-57. With the proposed improvements, the existing La Palma Avenue overcrossing bridge will be replaced with a new bridge. The design of this project was initiated on November 30, 2020. This quarter, the design team submitted the last of three 95 percent structures design and the 95 percent roadway design packages to Caltrans for review.

PROJECT J



Segment: SR-91, SR-55 to SR-241
Status: PROJECT COMPLETE

Contact: Rose Casey, Capital Projects • (714) 560-5729

Summary: This project added a general purpose lane (approximately six miles) in both directions of SR-91 between SR-55 and SR-241 in the cities of Anaheim and Yorba Linda. In addition to adding 12 lane miles to SR-91, the project also delivered a second eastbound exit lane at Lakeview Avenue, Imperial Highway, and Yorba Linda Boulevard/Weir Canyon Road off-ramps. Beyond these capital improvements, crews completed work on safety barriers, lane striping, and soundwalls. The final ED and PR were approved on April 24, 2009. Construction began on May 27, 2011, and opened to traffic in December 2012. The project was officially completed on March 5, 2013.



Segment: SR-91 Eastbound, SR-241 to SR-71

Status: PROJECT COMPLETE

Contact: Rose Casey, Capital Projects • (714) 560-5729

Summary: This project improved mobility and operations by adding an eastbound lane (approximately six miles) through a key stretch of SR-91 between Orange County's SR-241 and Riverside County's SR-71, widened existing eastbound lanes and shoulders, and reduced traffic weaving as a result of traffic exiting at SR-71 and Green River Road. The final ED and PR were approved on December 28, 2007. Construction began on September 16, 2009, and the improvements opened to traffic on December 2, 2010. The project was officially completed on January 31, 2011. Because this project was shovel-ready, OCTA was able to obtain American Recovery and Reinvestment Act funding for this M2 project, saving M2 revenues for future projects.

Segment: SR-91, SR-241 to I-15

Status: Riverside County Transportation Center's (RCTC) Design-Build – Initial Phase Complete on

March 20, 2017; Alternatives Analysis Completed

Contact: Rose Casey, Capital Projects • (714) 560-5729

Summary: This project plans to add a general purpose lane on SR-91 between SR-241 and I-15. Since the SR-91 corridor is one of the busiest in the region, implementation of this project requires coordinating and constructing the improvements in multiple segments and to capitalize on available funding. Freeway improvements that cross county lines require close coordination to maintain seamless travel. While the portion of this project between SR-241 and the Orange County/Riverside County Line is part of OCTA's M2 Project J, the matching segment between the county line and SR-71 is part of RCTC's Measure A. The sixth lane addition requires joint implementation to ensure smooth delivery of the project. With significant SR-91 freeway improvements taking place as a result of both counties' sales tax measures, the construction timing of the additional general purpose lane between SR-241 and SR-71 was anticipated to take place post-2035. However, RCTC requested OCTA's support to accelerate a portion of the ultimate project in the westbound direction (in Orange County) to address a bottleneck issue affecting the City of Corona. With OCTA's support, RCTC developed the 91 Westbound Corridor Operation Project, which began construction in late 2020 and was completed in January 2022.

In addition, OCTA and RCTC conducted a feasibility study to determine how best to implement the sixth general purpose lane while minimizing environmental and construction impacts in the eastbound direction between SR-241 and SR-71. In May 2020, the consultant team initiated efforts for the geometric and design alternatives analysis. The final alternatives analysis report was completed in April 2022. RCTC will lead the effort to proceed with the environmental phase of the project, to be referred to as the 91 Eastbound Corridor Operation Project. These efforts are anticipated to begin by late 2023.

PROJECT K

INTERSTATE 405 (I-405) PROJECTS

Segment: I-405, SR-73 to I-605

Status: Design-Build Underway - 92 Percent Complete
Contact: Rose Casey, Capital Projects • (714) 560-5729

Summary: OCTA and Caltrans are working together to widen I-405 by adding a general purpose lane (approximately 14 miles) between Euclid Street and I-605 in both directions and a second HOV lane in both directions that will combine with the existing HOV lane to provide dual express lanes in each direction of I-405 from SR-73 to I-605, otherwise known as the 405 Express Lanes.² The project limits span approximately 16 miles. Additional improvements include reconstruction of local interchanges and making improvements to freeway entrances and exits along the corridor from SR-73 to I-605 through the cities of Costa Mesa, Fountain Valley, Garden Grove, Huntington Beach, Los Alamitos, Seal Beach, and Westminster. The final ED and PR were approved on June 15, 2015. Construction activities began on January 31, 2017.

During the quarter, work continued on ROW acquisition, utility coordination, public outreach, installation of drainage systems, retaining walls, paving, and bridge construction. Design is substantially complete with the review of various design refinements and construction submittals ongoing. OCTA's toll lanes system integrator is under contract and working with OCTA and the design-builder. Construction on one-stage bridges (closed during construction) continued at Newland Street, Ward Street, and Warner Avenue. Two-stage bridges (partially closed but allows throughway traffic during construction) at Bolsa Avenue, Brookhurst Street, and Goldenwest Street are also underway. In total, 18 bridges will be replaced, of which 11 have been completed and opened to date. The remaining seven are in various stages of construction. In addition to one- and two-stage bridges, construction to widen the existing freeway bridges on the Beach Boulevard/Bolsa Avenue railroad crossing, old Navy railroad crossing, and at the Harbor Boulevard and Santa Ana River bridges is ongoing. Construction of the new SR-73/I-405 connector bridge is also underway. Public outreach, through virtual neighborhood meetings, continues to be held to discuss construction activities. Substantial completion of the project is anticipated in late 2023.

² The general purpose lane portion of the project is an M2 project and will be funded by a combination of local, state, and federal funds. The express lanes portion of the project is financed and paid for by those who choose to pay a toll and use the 405 Express Lanes.



PROJECT L

Segment: I-405, I-5 to SR-55

Status: Environmental Phase Complete

Contact: Rose Casey, Capital Projects • (714) 560-5729

Summary: This project studied potential improvements along approximately 8.5 miles of I-405 between I-5 and SR-55 in the City of Irvine. The project development team reviewed the alternatives and public comments received during public circulation, and as a result of the effort, recommended adding one general purpose lane in both directions. The final ED and PR were approved on August 31, 2018. To ensure coordination with other projects planned for construction and to avoid unreasonable impacts to the public, this project is currently scheduled to be constructed beyond the Next 10 Plan timeframe.

PROJECT M

INTERSTATE 605 (I-605) PROJECTS

Segment: I-605, Katella Avenue Interchange Improvements
Status: Design Phase Underway - 95 Percent Complete
Contact: Rose Casey, Capital Projects • (714) 560-5729

Summary: This project will make enhancements at the on- and off-ramps and operational improvements on Katella Avenue at the I-605 Interchange in the City of Los Alamitos. In addition, pedestrian and bicycle improvements will incorporate complete streets components, including enhanced safety for all modes of travel. The final ED and PR were approved on October 3, 2018. The design of this project was initiated on December 28, 2020. This quarter, the design team submitted the 100 percent roadway and structures design package and addressed subsequent comments. The design team also submitted a revised supplemental design standard decision document, continued coordination with the counties of Orange and Los Angeles on encroachment permit requirements for work near regional drainage facilities, updated the utility management matrix, revised technical environmental documentation, and completed appraisal maps and other ROW deliverables.



PROJECT N

FREEWAY SERVICE PATROL

Status: Service Ongoing

Contact: Patrick Sampson, Motorist Services • (714) 560-5435

Summary: Freeway Service Patrol (FSP) provides assistance to motorists whose vehicles have become disabled along Orange County freeways and removes congestion-causing debris from traffic lanes to reduce freeway congestion and collisions. In June 2012, M2 began supporting FSP with local funds to maintain existing service levels and expand services through 2041. During the quarter, FSP provided 14,503 services.³ Since June 2012, FSP has provided a total of 724,107 services³ on the Orange County freeway system.

³ Service calculations are based on all services provided as FSP is funded by M2 and external sources.



PROJECT O

REGIONAL CAPACITY PROGRAM

Status: 13th Call Applications Under Review

Contact: Charvalen Alacar, Planning • (714) 560-5401

Summary: This program, in combination with required local matching funds, provides funding for improvements on Orange County's Master Plan of Arterial Highways. Since 2011, through 12 calls, the Board has awarded 173 projects (211 project phases) totaling nearly \$354 million, including \$24 million in external funding. This includes the Board-approved escalation rate adjustments on February 13, 2023, due to recent extraordinary inflationary pressures. To date, 142 project phases have been completed, 49 are in various stages of implementation, and 20 have been cancelled by the awarded local jurisdictions. On August 8, 2022, the Board approved the release of the 13th call. Applications were received on October 20, 2022. Programming recommendations are anticipated to be presented to the Board in spring 2023.

OC Bridges Railroad Program

This program built seven grade separations (either under or overpasses) where high-volume streets are impacted by freight trains along the BNSF railroad in north Orange County. On September 13, 2021, the Board approved program closeout and budget adjustment to approximately \$666.55 million for all the OC Bridges grade separation projects, of which \$152.6 million was committed M2 and \$513.9 million in leveraged external funding. Funding reimbursement and closeout for all seven grade separation projects have been completed.

Segment: Kraemer Boulevard Grade Separation

Status: PROJECT COMPLETE

Contact: Rose Casey, Capital Projects • (714) 560-5729

Summary: This project grade separated the local street from railroad tracks by building an underpass for vehicular traffic under the railroad crossing in the cities of Anaheim and Placentia. Construction began on November 9, 2012, and the improvements opened to traffic on June 28, 2014. Construction acceptance was obtained in December 2014. OCTA turned over maintenance responsibilities to the cities and completed the one-year warranty in December 2015 with no issues or claims identified. Funding reimbursement and closeout have been completed.

Segment: Lakeview Avenue Grade Separation

Status: PROJECT COMPLETE

Contact: Rose Casey, Capital Projects • (714) 560-5729

Summary: This project grade separated the local street from railroad tracks by building a bridge for vehicular traffic over the railroad crossing and reconfiguring the intersection of Lakeview Avenue and Orangethorpe Avenue in the cities of Anaheim and Placentia. Construction began on March 3, 2014,





and the improvements opened to traffic on June 6, 2017. Construction acceptance was obtained in June 2018. OCTA turned over maintenance responsibilities to the cities and extended the one-year warranty to July 2019 for some minor repair items. The Board approved a final claim resolution in July 2019. Funding reimbursement and closeout have been completed.

Segment: Orangethorpe Avenue Grade Separation

Status: PROJECT COMPLETE

Contact: Rose Casey, Capital Projects • (714) 560-5729

Summary: This project grade separated the local street from railroad tracks by building a bridge for vehicular traffic over the railroad crossing in the cities of Anaheim and Placentia. Construction began on April 25, 2013, and the improvements opened to traffic on June 23, 2016. Construction acceptance was obtained in October 2016. OCTA turned over maintenance responsibilities to the cities and extended the one-year warranty to June 2019 for some minor repair items. No additional issues or repairs were identified. Funding reimbursement and closeout have been completed.

Segment: Placentia Avenue Grade Separation

Status: PROJECT COMPLETE

Contact: Rose Casey, Capital Projects • (714) 560-5729

Summary: This project grade separated the local street from railroad tracks by building an underpass for vehicular traffic under the railroad crossing in the City of Placentia. Construction began on October 5, 2011, and the improvements opened to traffic on March 12, 2014. Construction acceptance was obtained in December 2014. OCTA turned over maintenance responsibilities to the cities and completed the one-year warranty in December 2015 with no issues or repairs identified. Funding reimbursement and closeout have been completed.

Segment: Raymond Avenue Grade Separation

Status: PROJECT COMPLETE

Contact: Rose Casey, Capital Projects • (714) 560-5729

Summary: This project grade separated the local street from railroad tracks by building an underpass for vehicular traffic under the railroad crossing in the City of Fullerton. The City of Fullerton managed construction while OCTA provided construction oversight, public outreach, railroad coordination, and ROW support. Construction began on March 27, 2014, and the improvements opened to traffic on October 2, 2017. Construction acceptance was obtained in May 2018. OCTA turned over maintenance responsibilities to the City of Fullerton and completed the one-year warranty on constructed items. Funding reimbursement and closeout have been completed.





Segment: State College Boulevard Grade Separation

Status: PROJECT COMPLETE

Contact: Rose Casey, Capital Projects • (714) 560-5729

Summary: This project grade separated the local street from railroad tracks by building an underpass for vehicular traffic under the railroad crossing in the City of Fullerton. The City of Fullerton managed construction while OCTA provided construction oversight, public outreach, railroad coordination, and ROW support. Construction began on March 27, 2014, and the improvements opened to traffic on November 1, 2017. Construction acceptance was obtained in March 2018. OCTA turned over maintenance responsibilities to the City of Fullerton and completed the one-year warranty on constructed items. Funding reimbursement and closeout have been completed.

Segment: Tustin Avenue/Rose Drive Grade Separation

Status: PROJECT COMPLETE

Contact: Rose Casey, Capital Projects • (714) 560-5729

Summary: This project grade separated the local street from railroad tracks by building a bridge over the railroad crossing for vehicular traffic in the cities of Anaheim and Placentia. Construction began on April 22, 2013, and the improvements opened to traffic on December 7, 2015. Construction acceptance was obtained in October 2016. OCTA turned over maintenance responsibilities to the cities and extended the one-year warranty to November 2018 for some minor repair items. No additional issues or repairs were identified. Funding reimbursement and closeout have been completed.

PROJECT P

REGIONAL TRAFFIC SIGNAL SYNCHRONIZATION PROGRAM

Status: 13th Call Applications Under Review

Contact: Anup Kulkarni, Planning • (714) 560-5867

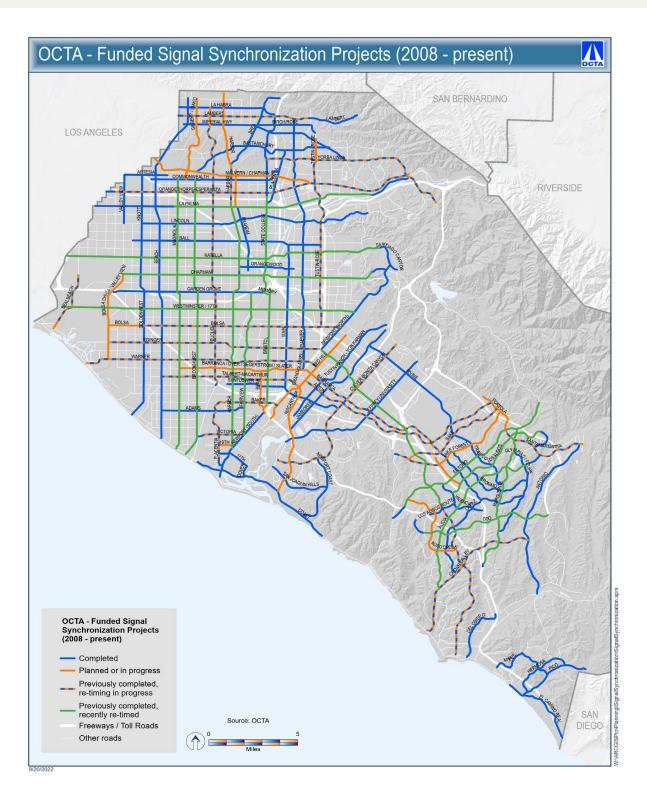
Summary: This program provides funding and assistance to implement multi-agency signal synchronization. The target of the program is to regularly coordinate a network of over 2,000 signalized intersections along 750 miles of roadway within Orange County. OCTA also leverages external funding to further enhance the efficiency of the street grid and reduce travel delays.

To date, OCTA and local agencies have synchronized more than 3,445 intersections over more than 886 miles of streets (98 completed projects). Through 12 calls, 109 projects⁴ totaling more than \$133.7 million have been awarded. This includes the Board-approved escalation rate adjustments on February 13, 2023, due to recent extraordinary inflationary pressures. Overall, OCTA has funded 128 projects⁴ totaling more than \$158.6 million, including \$30.5 million in leveraged external funding. On August 8, 2022, the Board approved the release of the 13th call. Applications were received on October 20, 2022. Programming recommendations are anticipated to be presented to the Board in spring 2023.

²³

⁴ To date, three projects totaling approximately \$1.6 million have been cancelled by the awarded local jurisdictions.





PROJECT Q

LOCAL FAIR SHARE

Status: Ongoing

Contact: Sean Murdock, Finance • (714) 560-5685

Summary: To help cities and the County of Orange keep up with the rising cost of repairing the aging street system, this program provides flexible funding intended to augment, not replace, existing transportation expenditures by the cities and the County. Annually, all local jurisdictions are reviewed to determine eligibility to receive M2 funds. All local jurisdictions have been found eligible to receive LFS funds. On a bimonthly basis, 18 percent of net revenues are allocated by formula. Since 2011, more than \$636.2 million in LFS payments have been provided to local jurisdictions.

For more details, see funding allocation by local agency on <u>pages 51-52</u>.



PROJECT R

HIGH FREQUENCY METROLINK SERVICE

Project R will increase rail services within the County and provide additional Metrolink service north of the City of Fullerton to the Los Angeles County Line. The program provides for track improvements, the addition of trains and parking capacity, upgraded stations, and safety enhancements to allow cities to establish quiet zones along the tracks. This program also includes funding for grade crossing improvements at high-volume arterial streets, which cross Metrolink tracks.

Project: Metrolink Grade Crossing Improvements

Status: PROJECT COMPLETE

Contact: Megan Taylor, Operations • (714) 560-5601

Summary: Enhancements at 50 of the designated 52 Orange County at-grade rail-highway crossings were completed in support of the Metrolink Service Expansion Program (MSEP) in October 2012. As a result of one private crossing, which did not allow OCTA to make enhancements, and one street closure, which eliminated the need for enhancements, the final count of enhanced rail-highway crossings was 50. Completion of the safety improvements provided each corridor city with the opportunity to establish a "quiet zone" at their respective crossings. Quiet zones are intended to prohibit the sounding of train horns through designated crossings, except in the case of emergencies, construction work, or safety concerns identified by the train engineer. The cities of Anaheim, Dana Point, Irvine, Orange, San Clemente, San Juan Capistrano, Santa Ana, and Tustin have established guiet zones within their communities.

Project: Metrolink Service Expansion Program

Status: PROJECT COMPLETE

Contact: Megan Taylor, Operations • (714) 560-5601

Summary: Following the completion of the MSEP improvements in 2012, OCTA deployed a total of ten new Metrolink intracounty trains operating between the cities of Fullerton and Laguna Niguel/Mission Viejo, primarily during the midday and evening hours.

In October 2019, several intracounty trains were extended to Los Angeles County to increase ridership through a redeployment of the trains without significantly impacting operating costs. Due to the COVID-19 pandemic, Metrolink implemented temporary service reductions. In April 2022, Metrolink partially restored some service in response to customer feedback and demand for more train trips. The three lines serving Orange County currently operate 45 weekday trains, 17 percent less service compared to the 54 weekday trains prior to COVID-19 related service reductions. During the quarter, ridership recovery continued to trend positively yet below expectations. Total boardings on the three lines serving Orange County are approximately 61 percent lower compared to the same quarter of FY 2018-19 (used as a pre-pandemic data set). Metrolink ridership has struggled to meet projections, thereby reducing farebox recovery. To exacerbate this shortfall, operating costs have increased. Consequently, Metrolink has postponed the full service restoration that was previously scheduled for implementation in October 2022 in order to manage costs while also working on campaigns to attract more riders. However, many variables affect ridership



recovery, such as prevalence of flexible remote work policies. Without changes in service levels, ridership growth, and operations and rehabilitation costs or availability of external funds, the current service cannot be sustained beyond FY 2035-36. OCTA will continue to actively engage with Metrolink and the other member agencies to monitor ridership levels and the corresponding financial impacts to M2.

Rail Corridor and Station Improvements

Additionally, under MSEP, funding is provided for rail line and station improvements to accommodate increased service. Rail station parking lot expansions and better access to platforms, among other improvements have been made or are underway. For schedule information on station improvement projects, please see the CAP pages on pages 53-57.

Project: Anaheim Canyon Metrolink Station Improvements

Status: PROJECT COMPLETE

Contact: Jim Beil, Capital Programs • (714) 560-5646

Summary: This project added a second main track and passenger platform, extend the existing passenger platform, add improvements to at-grade crossings for pedestrian circulation, and install new station amenities including benches, shade structures, and ticket vending machines. The improvements were completed on January 30, 2023.

Project: Fullerton Transportation Center Improvements

Status: PROJECT COMPLETE

Contact: Jim Beil, Capital Programs • (714) 560-5646

Summary: Completed early on, this project constructed a new five-level parking structure to provide additional transit parking at the Fullerton Transportation Center for both intercity rail service and commuter rail passengers. Construction on this city-led project began on October 18, 2010, and the improvements were completed on June 19, 2012. After completion, an elevator upgrade project was initiated with leftover savings. The elevator project modified the existing pedestrian bridge to add two new traction elevators, one on each side. The City of Fullerton was the lead on this project, which was completed on May 1, 2019.


Project: Laguna Niguel/Mission Viejo Metrolink Station Americans with

Disabilities Act (ADA) Ramps

Status: PROJECT COMPLETE

Contact: Jim Beil, Capital Programs • (714) 560-5646

Summary: This project added new ADA-compliant access ramps on either side of the pedestrian undercrossing and a unisex ADA-compliant restroom, vending machine room, and three passenger canopies. Construction began on February 23, 2016, and the improvements were completed on September 20, 2017.



Project: Orange Transportation Center Metrolink Parking Structure

Status: PROJECT COMPLETE

Contact: Jim Beil, Capital Programs • (714) 560-5646

Summary: This project includes a 608-space, five-level, shared-use parking structure that is located on Lemon Street between Chapman Avenue and Maple Street in the City of Orange. Per a cooperative agreement between OCTA and the City of Orange, the City of Orange led the design phase, and OCTA led the construction phase of the project. Construction began on July 17, 2017, and the improvements were completed on February 15, 2019.

Project: New Placentia Metrolink Station and Parking Structure

Status: Design Complete; Ready for Advertisement subject to BNSF construction and

maintenance (C&M) agreement

Contact: Jim Beil, Capital Programs • (714) 560-5646

Summary: This project will construct a new Metrolink station to include platforms, parking, a new bus stop, and passenger amenities in the City of Placentia. Plans for the proposed Placentia Metrolink Station Project were near completion when the City of Placentia requested to modify them to include a parking structure to be built where surface parking had been designed. On June 27, 2016, the Board approved a cooperative agreement with the City of Placentia that revised the project's scope and budget, and with the changes, the City of Placentia will contribute towards the cost. The project will also include a third track which should assist with the on-time performance of train operations and provide operational flexibility for both freight and passenger trains. OCTA is the lead agency for the design and construction and BNSF will be the lead on rail construction. The final design was completed on July 22, 2017. The project will be ready to advertise once a C&M agreement with BNSF is in place. Due to dependency on the C&M agreement, this project is marked as a cost/schedule risk in the CAP.

Project: San Clemente Pier Station Lighting

Status: PROJECT COMPLETE

Contact: Jim Beil, Capital Programs • (714) 560-5646

Summary: This OCTA-led project added lighting to the existing platform and new decorative handrails at the San Clemente Pier Station in the City of San Clemente. The improvements were completed on March 17, 2017, and project closeout was completed in the same month.

Additional Rail Corridor Improvements

In September 2021, a failing slope severely degraded the railroad track structure in the City of San Clemente. Emergency repair efforts were taken between late 2021 and early 2022. However, recent higher tidal events have continued to impact the stability of the track, leading to a suspension of rail service. The Board adopted a resolution in October 2022 to authorize OCTA to take all necessary actions to address the emergency need for railroad track stabilization. Emergency work to stabilize the railroad track is underway and anticipated to be complete in early 2023. The repairs during this phase of the work are funded from the commuter rail fund and some state emergency funds. Future updates to the Next 10 Plan will need to consider the financial implications of the additional long-term track improvement needs.





Completed:

- Installation of the Control Point project at Fourth Street in the City of Santa Ana, which provided greater efficiency and reliability for passenger rail service
- Implementation of Positive Train Control system, which improves rail safety by monitoring and controlling train movement
- Implementation of video surveillance systems at the Fullerton, Irvine, Laguna Niguel, Mission Viejo, Orange, Santa Ana, and Tustin stations
- Railroad ROW Slope Stabilization project at eight locations within the rail corridor to prevent future erosion and slope instability
- Replacement of detectable tiles and painted guidelines at six stations to meet the Federal Transit Administration (FTA) State of Good Repair requirement, enhance safety, and provide clear warnings to passengers
- Replacement of stairs at the Fullerton Transportation Center
- ROW acquisition to replace the San Juan Creek railroad bridge in the City of San Juan Capistrano, which will not preclude a future bicycle trail on the south end along the creek

Underway:

- Design of additional slope stabilization and drainage improvements in Mission Viejo and Laguna Niguel
- Emergency track stabilization in the City of San Clemente

Project: Sand Canyon Grade Separation

Status: PROJECT COMPLETE

Contact: Rose Casey, Capital Projects • (714) 560-5729

Summary: This project separated the local street from railroad tracks in the City of Irvine by constructing an underpass for vehicular traffic. Construction began on May 3, 2011, and the improvements opened to traffic on July 14, 2014. The project was completed, and construction acceptance was obtained from the City of Irvine on January 15, 2016. The project completed the one-year warranty period, and no repairs were identified. The project closed out in January 2017.

Project: Tustin Metrolink Station Parking Structure

Status: PROJECT COMPLETE

Contact: Jim Beil, Capital Programs • (714) 560-5646

Summary: This early completion project provided additional parking at the Tustin Metrolink Station to meet requirements associated with MSEP by constructing a new four-story parking structure with approximately 735 spaces and on-site surface parking. Construction on the parking structure began on October 27, 2010 and opened to the public on September 22, 2011.



Project: Laguna Niguel to San Juan Capistrano Passing Siding Project

Status: PROJECT COMPLETE

Contact: Jim Beil, Capital Programs • (714) 560-5646

Summary: This project added a new passing siding railroad track (approximately 1.8 miles) adjacent to the existing mainline track, which enhanced the operational efficiency of passenger services within the LOSSAN rail corridor. Construction began on March 12, 2019, and the improvements were completed on November 17, 2020.

PROJECT S

TRANSIT EXTENSIONS TO METROLINK

To broaden the reach of Metrolink to other Orange County cities, communities, and activity centers, Project S includes a competitive program that allows cities to apply for funding to connect passengers to their final destination via transit extensions. There are currently two categories for this program: a fixed-quideway program (streetcar) and a rubber tire transit program.

Project: OC Streetcar

Status: Full Funding Grant Agreement Executed November 30, 2018; Construction Work Ongoing,

Vehicle Production Ongoing, Limited Notice to Proceed (NTP) Executed with Operations

and Maintenance (O&M) Contractor

Contact: Ross Lew, Rail • (714) 560-5775

Cleve Cleveland, Rail • (714) 560-5535

Summary: The OC Streetcar will serve the SARTC through Downtown Santa Ana, and the Civic Center to Harbor Boulevard in the City of Garden Grove. At the request of the two cities, OCTA is serving as the lead agency for the project. Construction on the project began on November 19, 2018.

Construction

Track installation continued on eastbound Santa Ana Boulevard between Santiago Street and Minter Street, and westbound Santiago Street to Poinsettia Street. Overall, approximately 85 percent of the embedded track has been installed throughout the alignment. In addition, track installation in the maintenance facility yard continues. Shims are being installed to finalize the track profile on the Santa Ana River and Westminster Bridges.

In the Pacific Electric ROW portion of the alignment, fence installation is ongoing. At the maintenance and storage facility (MSF), key activities near completion include installation of exterior walls, conduit and piping, roofing material and skylights, girder painting, and shop tracks. Ongoing installation of heating, ventilation, and air conditioning, and yard track and parking lot paving continue. Construction on the MSF for vehicle storage is anticipated to be substantially completed by fall 2023.



Other ongoing construction activities include preparation of various street intersections and placement of new traffic signal poles, service connections for the four traction power substations, placement of remaining overhead catenary system (OCS) poles, placement of OCS hardware, and station platform canopies.

Vehicle

The vehicle manufacturer continues production of eight S700 streetcar vehicles. Currently, Car 1 is awaiting final inspection and First Article Inspection (FAI) closeout. The FAI for Car 1, conducted in May 2022, had open items for reinspection that were conducted in mid-September 2022. Most of the open items were signed off at this reinspection, with the remaining items to be closed in April 2023. Cars 2 through 7 are in the final stages of manufacturing with installation of the last remaining vehicle components. Car 8 is in final assembly and preparations are underway to commence static and dynamic testing in the second quarter of 2023.

Operations

The O&M general manager continued preparation of procedures and documentation in compliance with all applicable FTA and California Public Utilities Commission requirements. During the reporting period, staff coordinated with the O&M contractor on the timing for the execution of the full notice to proceed. Pending final coordination, staff is anticipated to return to the Board in April 2023 to update the costs and extend the limited NTP.

On February 14, 2023, an Invitation for Bid was released for a Hi-Rail Bucket Truck to be used for operations and maintenance of the streetcar system. Bids were received on March 6, 2023. Recommendations for award are anticipated to be presented to the Board in April 2023.

Cost and Schedule

In September 2022, staff conducted a project risk assessment consistent with achieving 70 percent construction completion. Results of the risk analysis, including an update to the project cost, and schedule are anticipated to be presented to the Board in April 2023.

Project: Bus and Station Van Extension Projects

Status: Last Service Completed on June 30, 2020; No Future Calls Anticipated

Contact: Charvalen Alacar, Planning • (714) 560-5401

Summary: Bus and station van extension projects help enhance the frequency of service in the Metrolink corridor by linking communities within the central core of Orange County to commuter rail. To date, the Board has approved one round of funding for bus and van extension projects, totaling over \$732,000. On July 23, 2012, the Board approved funding for one project in the City of Anaheim and three projects in the City of Lake Forest. The City of Lake Forest has cancelled all three projects. The Anaheim Canyon Metrolink Station Bus Connection project provided service between the Anaheim Canyon Metrolink station and the Anaheim Resort area; this project was completed on June 30, 2020, under Project S. The service continues under a Project V grant and is subject to meeting minimum performance requirements as part of the Project V program.



PROJECT T

METROLINK GATEWAYS

Project: Anaheim Regional Transportation Intermodal Center

Status: PROJECT COMPLETE

Contact: George Olivo, Capital Programs • (714) 560-5872



Summary: This project constructed the ARTIC located at 2626 East Katella Avenue in the City of Anaheim. ARTIC is a major multimodal transportation hub serving commuters and residents in the City of Anaheim. In addition to OCTA buses and Metrolink trains, ARTIC provides transit connections to Pacific Surfliner Amtrak, Anaheim Resort Transit, shuttle and charter bus service, taxis, bicycles, other private transportation services available, and accommodates future high-speed rail trains. The City of Anaheim, which led the construction effort, began construction on September 24, 2012, and opened the facility to rail and bus service on December 6, 2014. This facility replaced the former Anaheim Metrolink Station that was located on the opposite side of the freeway in the Los Angeles Angels of Anaheim Stadium parking lot.

PROJECT U

EXPAND MOBILITY CHOICES FOR SENIORS AND PERSONS WITH DISABILITIES

Project U expands mobility choices for seniors and persons with disabilities, and includes the SMP, the SNEMT Program, and the Fare Stabilization Program. Since inception, more than \$115.3 million^{5,6} in Project U funding has been provided under M2.

Project: Senior Mobility Program

Status: Ongoing

Contact: Jack Garate, Transit • (714) 560-5387

Summary: The SMP provides one percent of net M2 revenues to eligible local jurisdictions to provide transit services that best meet the needs of seniors living in their community. According to the SMP Funding and Policy Guidelines, M2 revenue is allocated to local jurisdictions proportionally, relative to the total county's senior population, by the residents aged 60 and above multiplied by available revenues. The remaining unallocated funds are distributed to the M2 Project U Fare Stabilization Program.

⁵ Payments are made every other month (January, March, May, July, September, and November). July payments are based on June accruals, and therefore counted as June payments. The amount totaled for one fiscal year quarter either covers one or two payments, depending on the months that fall within that quarter.

⁶ Only includes disbursed funds. On October 12, 2020, the Board approved a temporary exception to the SMP guidelines, which allows for OCTA to hold allocations in reserve for agencies with suspended services due to the COVID-19 pandemic. The state lifted the State of Emergency on February 28, 2023, which triggered the 30-day requirement to resume transportation service. All withheld funds will be released with the next bimonthly disbursement.



Since inception, more than \$33 million⁷ has been provided to support more than 2.7 million boardings for seniors traveling to medical appointments, nutrition programs, shopping destinations, and senior and community center activities. This quarter, more than \$1.3 million^{7,8} was paid out to 31 of the 32 participating cities that are currently active. One city has temporarily suspended services due to the COVID-19 pandemic.

⁷ Only includes disbursed funds. On October 12, 2020, the Board approved a temporary exception to the SMP guidelines, which allows for OCTA to hold allocations in reserve for agencies with suspended services due to the COVID-19 pandemic. The state lifted the State of Emergency on February 28, 2023, which triggered the 30-day requirement to resume transportation service. All withheld funds will be released with the next bimonthly disbursement.

Project: Senior Non-Emergency Medical Transportation Program

Status: Ongoing

Contact: Jack Garate, Transit • (714) 560-5387

Summary: This program provides one percent of net M2 revenues to supplement existing countywide SNEMT services. Since inception, nearly \$35.6 million has been allocated to support more than 1.4 million SNEMT boardings⁹. This quarter, more than \$1.4 million⁸ in SNEMT funding was paid to the County of Orange.

Project: Fare Stabilization Program

Status: Ongoing

Contact: Sean Murdock, Finance • (714) 560-5685

Summary: From 2011 to 2015, one percent of net M2 revenues was dedicated to stabilizing fares and providing fare discounts for bus services and specialized ACCESS services for seniors and persons with disabilities. Effective January 28, 2016, an amendment to the M2 Ordinance adjusted this amount to 1.47 percent of net M2 revenues to be dedicated to the Fare Stabilization Program.

More than \$2.1 million⁸ in revenue was allocated this quarter to support the Fare Stabilization Program. The amount of funding utilized each quarter varies based on ridership. During the quarter, based on more than 2.2 million program-related boardings recorded on fixed-route and ACCESS services, approximately \$652,000 was utilized. The senior and disabled boardings recorded are based on pass sales and ACCESS boardings figures. Since inception, more than \$46.7 million has been allocated to support more than 139 million program-related boardings.

⁸ Payments are made every other month (January, March, May, July, September, and November). July payments are based on June accruals, and therefore counted as June payments. The amount totaled for one fiscal year quarter either covers one or two payments, depending on the months that fall within that quarter.

⁹ The SNEMT program is operated by the County of Orange Office on Aging. Total boardings are calculated based on all services funded by M2 and the County of Orange.



PROJECT V

COMMUNITY-BASED TRANSIT/CIRCULATORS

Status: Service Updates

Contact: Charvalen Alacar, Planning • (714) 560-5401

Summary: This program provides funding for local jurisdictions to develop local bus transit services, such as community-based circulators and shuttles, which complement regional bus and rail services to meet needs in areas not adequately served by regional transit. To date, through a competitive process, OCTA has issued four calls (June 2013, June 2016, June 2018, and April 2020), which have awarded 35 projects and ten planning studies totaling approximately \$52 million. Out of the 35 projects, 16 are currently active, 13 have been cancelled (primarily due to low ridership), three have not yet initiated service (two projects have existing grants utilizing remaining funds and one is re-determining the service area based on current ridership demand), and three have been completed.

On January 25, 2021, the Board approved changes to the Project V program guidelines to better support these key community services in a post-COVID-19 environment. Key revisions included modifying minimum performance standards and allowing for escalation in the subsidy per boarding and annual FY funding caps. Staff continued to work with local jurisdictions to update existing cooperative agreements to incorporate these programmatic changes.

OCTA receives ridership reports from local agencies on a regular basis to monitor the success of these services against performance measures adopted by the Board. Currently, most of these services are generally meeting the January 2021 modified performance metrics. The most recent Project V ridership report was presented to the Board on January 23, 2023. Lessons learned from the success of implemented services are incorporated into recommendations for future funding guidelines and programming recommendations. The next Project V ridership report is anticipated to be presented to the Board in July 2023. Staff is analyzing revenues for future calls and is currently assessing the timing of the next Project V call.



PROJECT W

SAFE TRANSIT STOPS

Status: City-Initiated Improvements Underway or Completed

Contact: Charvalen Alacar, Planning • (714) 560-5401

Summary: This program provides funding for passenger amenities at the busiest transit stops across Orange County. Stop improvements are designed to ease transfers between bus lines and provide passenger amenities such as the installation of bus benches or seating, shelters, and lighting.

To date, through a competitive process, OCTA has issued three calls (July 2014, June 2019, and September 2020), which have awarded just over \$3.1 million to support improvements at 122 locations. Of the 122 projects, 56 have been completed, 56 are in various stages of implementation, and ten have been cancelled. Staff is reviewing M2 revenues and assessing the appropriate timing for the next call.



PROJECT X

CLEAN UP HIGHWAY AND STREET RUNOFF THAT POLLUTES BEACHES

Project: Environmental Cleanup Program

Status: Released 13th Tier 1 Call

Contact: Dan Phu, Planning • (714) 560-5907

Summary: This program implements street and highway-related water quality improvement programs and projects that assist agencies countywide with federal Clean Water Act standards for urban runoff. It is intended to augment, not replace, existing transportation-related water quality expenditures and to emphasize high-impact capital improvements over local operations and maintenance costs. The ECAC is charged with making recommendations to the Board on the allocation of funds. These funds are allocated on a countywide, competitive basis to assist agencies in meeting the Clean Water Act standards for controlling transportation related pollution.

The ECP is composed of a two-tiered funding process focusing on early priorities (Tier 1), and a second program designed to prepare for more comprehensive capital investments (Tier 2). All Orange County cities plus the County of Orange have received funding under this program. To date, there have been 12 rounds of funding under the Tier 1 grants program.

A total of 212 projects, amounting to more than \$33 million, have been awarded by the Board since 2011. Of the 212 projects, construction on 177 projects have been completed, 24 are in various stages of implementation, and 11 have been cancelled by the awarded agency. The 13th call was released on February 13, 2023. Applications are due on April 27, 2023, with programming recommendations anticipated in summer 2023. Staff estimates that nearly 60 million gallons of trash have been captured as a result of the installation of Tier 1 devices since the inception of the Tier 1 Program in 2011. This is equivalent to filling nearly 138 football fields with one foot deep of trash. Over time, the volume of trash captured is expected to increase.

In addition, there have been two rounds of funding under the Tier 2 grants program. A total of 22 projects in the amount of \$27.89 million have been awarded by the Board since 2013. Of the 22 projects, construction on 17 projects have been completed and four projects have been cancelled by the awarded agency. It is estimated that Tier 2-funded projects, once fully functional, will have an annual groundwater recharge potential of approximately 157 million gallons of water from infiltration or through pumped and treated recharge facilities. The appropriate timing of the next Tier 2 call is being assessed and will be determined by funding availability as well as the number of viable projects from eligible agencies.

FREEWAY MITIGATION

Segment: Environmental Mitigation Program

Status: Biological Permits Issued and Conservation Plan in Place

Contact: Dan Phu, Planning • (714) 560-5907

Summary: Working in collaboration with the United States Fish and Wildlife Service and the California Department of Fish and Wildlife (Wildlife Agencies), this program allocates funds to acquire land and fund



habitat restoration projects to offset the environmental impacts of M2 freeway projects. In June 2017, OCTA received biological resource permits after completing a state and federal Conservation Plan. This Conservation Plan commits to protecting the natural habitat and wildlife on OCTA's Preserves, funding multiple habitat restoration projects, and minimizing impacts to resources during construction of M2 freeway projects - allowing streamlined project approvals for the M2 freeway projects with little additional coordination from the Wildlife Agencies. This program represents the culmination of years of collaboration and support by the Board, environmental community, and Wildlife Agencies. The OCTA Conservation Plan is unique, as it is only the second state/federal conservation plan approved in Orange County.

The Conservation Plan also includes a streamlined process for coordination for streambed alteration agreements for portions of freeway projects that cross through streams and riverbeds. In 2017, the United States Army Corps of Engineers (Corps) issued a programmatic permit to OCTA and Caltrans (as owner/operator of the state highway system). The State Board provided a letter to OCTA in 2018, which further secured assurances related to advanced mitigation and freeway project permit issuance. These efforts are the result of years of collaboration between OCTA, the Corps, and the State Board, and constitute another groundbreaking milestone for the M2 EMP.

The Board has approved the acquisition of seven properties (Preserves) totaling 1,300 acres and 12 restoration projects totaling 350 acres. The restoration project plans have been approved by the Wildlife Agencies and are currently at various stages of implementation. To date, five restoration projects have been completed and have been approved by the Wildlife Agencies. The Board authorized \$42 million (inclusive of setting aside funds for long-term land management) for property acquisitions, \$10.5 million to fund habitat restoration activities, and \$2.5 million for conservation plan development and program support, for a total of approximately \$55 million.

The fifth restoration project to achieve sign off from the Wildlife Agencies was the United States Forest Service (USFS) dam removal restoration project. The project enhanced aquatic organism passage and stream habitat in Silverado, Holy Jim, Trabuco, and Upper San Juan Creeks. Removing human-made dams in these creeks is essential to supporting native aquatic species and providing suitable habitat for potential re-establishment of extirpated species. The project was approved by the EOC and Wildlife Agencies in 2017. The restoration activities began in 2018 and were completed in 2020. USFS removed 14 dams from San Juan Creek in addition to dams and dam remnants in Trabuco and Holy Jim Creeks. The two-year post monitoring period was completed at the end of 2022.

The Conservation Plan requires the establishment of an endowment to fund the long-term management of the Preserves. The most recent Board-adopted 2022 Next 10 Plan confirms that OCTA will be able to continue endowment deposits of \$2.9 million annually. To date, OCTA has made seven endowment deposits. As of March 31, 2023, the endowment balance was \$23,112,620, which is below the target of \$23,750,112 for the third quarter of FY 2022-23. Based on the performance to date, current projections indicate that OCTA still remains on track to meet the endowment target of \$46.2 million in FY 2027-28; however, the performance of the endowment fund may affect the timeframe. The next report summarizing the status of the endowment is anticipated to be presented to the Board in June 2023.



Staff will continue to oversee and provide endowment updates to the Board, Finance and Administration (F&A) Committee and the Environmental Oversight Committee (EOC) on a regular basis. Resource management plans (RMP) for the Preserves were finalized in 2018. These RMPs guide the management of the Preserves as outlined within the Conservation Plan. The RMPs will be reviewed and updated as necessary, approximately every five years. OCTA will begin a comprehensive review of the RMPs for any applicable updates this year. All revisions will be shared with the EOC and will be posted on OCTA's website. Staff will continue to oversee and manage the Preserves until a long-term manager(s) is established.

As required by the Conservation Plan, OCTA is developing fire management plans (FMP) for the Preserves. Each Preserve will have its own separate FMP. These FMPs will provide guidelines for decision-making at all stages, including fire prevention, pre-fire vegetation management, suppression activities, and post-fire responses that are compatible with conservation and stewardship responsibilities. All seven of the FMPs have been drafted and reviewed by the Wildlife Agencies. The FMPs were completed in early 2023. They are now pending signatures from the applicable fire entities. Once complete, they will be shared with the EOC, posted on OCTA's website and incorporated into the RMPs.

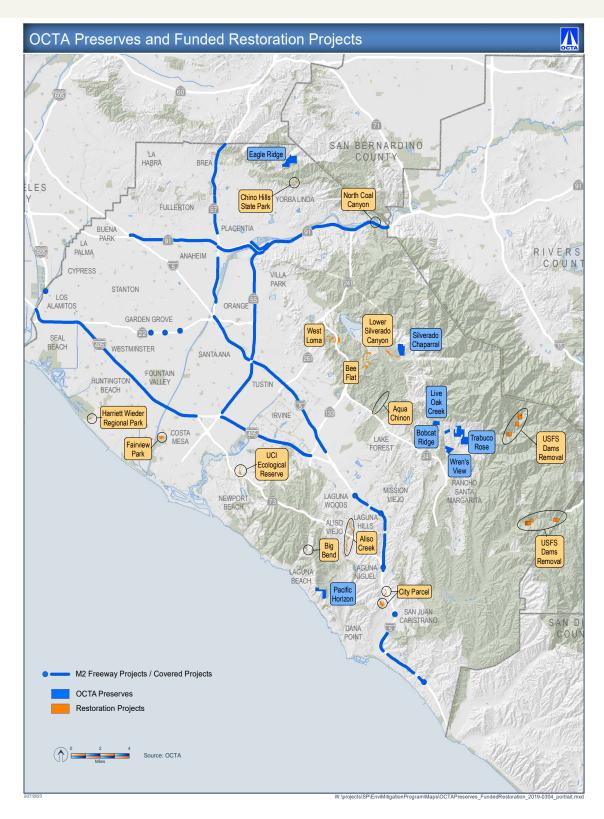
Conservation Plan reports are completed annually. These reports include the tracking of impacts associated with covered freeway improvement projects, other management and monitoring activities on Preserves, status and activities, the progress of the restoration projects, plan administration, and public outreach activities. Annual reports are reviewed and must be approved by the Wildlife Agencies. In summary, the annual reports to date document that OCTA's activities through 2021 were in compliance and on target with the Conservation Plan commitments. The 2022 annual report is in development and anticipated to be shared with the Board in June 2023. OCTA will continue with its efforts to complete the required objectives on time

To date, multiple freeway projects have utilized the Conservation Plan and/or the Clean Water Act's streamlined permitting process. Some of the projects that benefit from these mechanisms include: Project C (I-5 from SR-73 to El Toro Road), Project I (SR-91 from SR-55 to Lakeview Avenue), Project K (I-405 from SR-73 to I-605), and Project M (I-605, Katella Avenue Interchange). If these mechanisms were not in place, it is anticipated that these projects would incur an additional \$700,000 to \$2.5 million (in 2018 dollars) in mitigation-related costs and unknown schedule risks. Furthermore, a strong partnership has been forged through collaboration with the environmental community.

Docent-led hikes and equestrian ride tours are offered throughout the year at various OCTA Preserves. A docent-led hike was hosted by OCTA at the Wren's View Preserve on February 4, 2023. Due to rain and wet conditions, all other scheduled equestrian rides during the quarter were cancelled. The schedule for the remainder of 2023 is available at www.PreservingOurLegacy.org.

As part of the safeguards in place for the M2 Program, a 12-member EOC makes recommendations on the allocation of environmental freeway mitigation funds and monitors the implementation of the Conservation Plan between OCTA and state and federal Wildlife Agencies. The EOC has led efforts with policy recommendations to the Board and has operated in an open and transparent manner which has garnered the trust of stakeholders, ranging from the environmental community to the recreational community to Orange County citizens. See the map of Preserves and funded restoration properties on the following page. 38







PROGRAM MANAGEMENT OFFICE

Contact: Francesca Ching, PMO Manager • (714) 560-5625

The M2 PMO provides inter-divisional coordination for all Measure M-related projects and programs. To ensure agency-wide compliance, the PMO holds a bimonthly committee meeting comprised of executive directors and key staff from each of the divisions, who meet to review significant issues and activities within the M2 programs. This quarter, the focus of the PMO has been on several major items, including the following:

Market Conditions Forecast and Risk Analysis

On September 11, 2017, the Board was presented with a Next 10 Plan Market Conditions Forecast and Risk Analysis Report conducted by Dr. Wallace Walrod and Dr. Marlon Boarnet. The consultant's analysis identified strong potential for OCTA to experience an increasing cost environment during the Next 10 Plan delivery years. This, coupled with a reduction in revenue, could present the potential for significant challenges in the delivery of M2 and the Next 10 Plan.

The Board directed staff to continue to work with the consultant team to monitor and track key early warning indicators and provide the Board with updates in a timeline consistent with updates on the M2 sales tax revenue forecast. The consultant team continues to analyze trends in material costs, labor costs, and general economic conditions to determine a range of potential cost impacts providing insight on OCTA's capital program twice a year. The next update of the market conditions forecast is anticipated to be provided to OCTA in spring 2023.

Next 10 Delivery Plan

On November 14, 2016, the Board adopted the Next 10 Plan, which provides guidance on the delivery of M2 projects and programs between FY 2016-17 and FY 2025-26. In December 2020, the Board approved to shift the timeframe to FY 2020-21 through FY 2029-30. The intent is for the Next 10 Plan to be a living document with delivery timeframes shifted every two years to ensure revenue and project information stay current. The PMO monitors progress on the ten deliverables identified in the Next 10 Plan and provides status updates.

Annually, OCTA reviews the Next 10 Plan and M2 program assumptions based on changes to the revenue forecast and updated project cost and schedules. On November 14, 2022, the Board approved the 2022 Next 10 Plan, which spans FY 2022-23 to FY 2031-32. The 2022 Next 10 Plan incorporated the updated forecast of \$15 billion (supplemented with external revenue – Federal, State, and local dollars), updated project cost and schedules, and outlined key OC Go project and program milestones to be delivered in the next ten years. Prudent financial decisions to date result in a delivery plan that continues to fulfill OCTA's commitment to the voters in Orange County.



M2 Performance Assessment

The M2 Ordinance includes a requirement for a performance assessment to be conducted at least once every three years to evaluate OCTA's efficiency and effectiveness in the delivery of M2 as committed to the voters. Four performance assessments have been completed covering FY 2006-07 through FY 2008-09, FY 2009-10 through FY 2011-12, FY 2012-13 through FY 2014-15, and FY 2015-16 through FY 2017-18. Findings and recommendations are implemented as appropriate. The fifth assessment began in July 2021 and covers the period between July 1, 2018, and June 30, 2021. The consultant team presented the final report to the Executive Committee on April 4, 2022, and the Board on April 25, 2022. The consultant's report reflected a positive assessment of OCTA's efficiency and effectiveness in the delivery of M2 projects and programs. While there were no significant findings, four recommendations for enhancements were made: planning for the long-term management of the Preserves, two regarding cybersecurity practices, and suggestions to better assess OC Go awareness. Actions to address these recommendations are underway and are anticipated to be completed by the end of FY 2022-23.

M2 Ordinance Tracking Matrix

The M2 Ordinance includes numerous requirements that staff must follow to keep the commitment to Orange County voters through the passage of M2. The PMO annually updates the M2 Ordinance Tracking Matrix to verify that OCTA complies with all requirements detailed in the M2 Ordinance. During the quarter, staff continued efforts to update the tracking matrix for calendar year 2022. It is anticipated that the matrix will be completed in early 2023 and shared with the TOC audit subcommittee in May 2023.

PMO M2 Tracking Tools

The PMO has developed several tracking tools to assist in reporting consistency and increased transparency of the M2 program. See the following for a brief explanation of PMO M2 tracking tools and their current status:

Local Jurisdiction Fact Sheets

Fact sheets have been created for the County of Orange and each of Orange County's 34 cities. The city fact sheets provide data on transportation and transit projects (funded through M2, state, and federal grants) in a format that emphasizes key points concisely on a single printed page. The city fact sheets are utilized when speaking with the jurisdictions to provide a summary overview of how OCTA has provided the local agency with funding (M2 and other) and transportation improvements. The next update of the city fact sheets is anticipated in summer 2023.

Engineer's Estimate versus Bids Tracking

The estimate versus bid tracking process allows the PMO to monitor the bidding environment for capital projects in the M2 Program. Capital projects that were planned for and began construction early in the M2 Program have shown cost savings due to a favorable bidding environment during the recession. For these earlier M2 projects, savings can be primarily traced back to construction costs.

Highway project constructions bids in the region are reflecting a variable market with a high number of bidders, but recent market conditions analyses have indicated that OCTA will experience an increasing



cost environment related to increased demand for construction services, lack of labor resources, and increased construction material costs. It should be noted that the engineer's estimate is based on several factors – such as bidding history and historical and current market rates (materials, labor, equipment, etc.) – and adjusted accordingly for the project's conditions. Because the estimate uses prior information, there may be a lag between an uptick or a downtick in the market. Staff will continue to track the construction market and update the spreadsheet as appropriate.

M2 Administrative Safeguards

M2 includes a one percent cap on administrative expenses for salaries and benefits of OCTA administrative staff on an annual basis. In a legal opinion on M2, it was determined that in years where administrative salaries and benefits are above one percent, only one percent can be allocated with the difference borrowed from other non-M2 fund sources. Conversely, in years where administrative salaries and benefits are below one percent, OCTA can still allocate the full one percent for administrative salaries and benefits but may use the unused portion to repay the amount borrowed from prior years in which administrative salaries and benefits were above one percent.

Based on the original M2 revenue projections, OCTA expected to receive \$24.3 billion in M2 funds, with one percent of total revenues available to fund administrative salaries and benefits over the life of the program. As M2 revenue projections declined (currently \$15 billion or 38 percent lower) because of economic conditions, the funds available to support administrative salaries and benefits have also declined from the original expectations. While revenue has declined, the administrative effort needed to deliver M2 remains the same. Additionally, the initiation of the Early Action Plan (EAP) in 2007 required administrative functions four years prior to revenue collection. While the EAP resulted in project savings and significant acceleration of the program, administrative functions were required during this time with associated administrative costs.

As a result of the aforementioned factors, OCTA has incurred higher than one percent administrative costs. OCTA has Board approval to use funds from the Orange County Unified Transportation Trust (OCUTT) fund to cover costs above the one percent, and to repay those funds with interest in future years when OCTA administrative costs fall below the one percent cap. OCTA has borrowed approximately \$5.2 million from OCUTT to date. At the end of June 30, 2021, the total borrowings to date from OCUTT along with accrued interest were paid off.

Staff meets quarterly to review all labor costs to ensure costs attributed to the one percent cap are accurately reported and that there are no misplaced project-related costs.

Taxpayer Oversight Committee

The M2 Ordinance requires a TOC to oversee compliance with the M2 Ordinance. With the exception of the elected Auditor Controller of Orange County, who is identified as the chair in the M2 Ordinance, all other members cannot be elected or appointed officials. Members are recruited and screened for expertise and experience independently by the Grand Jurors Association of Orange County and are selected from the qualified pool by lottery. The TOC is scheduled to meet every other month. The responsibilities of the 11-member M2 TOC are to:



- Approve, by a vote of no less than two-thirds of all committee members, any amendments to the Plan proposed by OCTA which changes funding categories, programs, or projects identified on page 31 of the Plan
- Receive and review the following documents submitted by each eligible jurisdiction:
 - o Congestion Management Program
 - Mitigation Fee Program
 - o Expenditure Report
 - Local Traffic Signal Synchronization Plan
 - Pavement Management Plan
- Review yearly audits and hold an annual public hearing to determine whether OCTA is proceeding
 in accordance with the Plan
- Receive and review the triennial performance assessments of the Orange County Local Transportation Authority to assess the performance of OCTA in carrying out the purposes of the Ordinance
- The TOC Chair shall annually certify whether M2 funds have been spent in compliance with the Plan

On February 14, 2023, the TOC received the M2 Quarterly Revenue and Expenditure Report through December 2022, received presentations on local community transit/circulators, third quarter FY 2022-23 M2 quarterly progress report, I-405 Improvement Project, escalation rate adjustment recommendations for prior RCP and RTSSP program allocations, and an update on the water quality program.

Two subcommittees assist the TOC with their safeguard responsibilities: the AER Subcommittee and the Audit Subcommittee. The AER Subcommittee meets a few times per year, as needed, to receive and review the following documents submitted by local jurisdictions to be deemed eligible to receive M2 funding: Congestion Management Program, Mitigation Fee Program, Local Signal Synchronization Plan, Pavement Management Plan, and Expenditure Reports. The Audit Subcommittee meets as needed and is responsible for reviewing the quarterly M2 Revenue and Expenditure Reports and the Annual M2 Audit, as well as any other items related to M2 audits.

M2 FINANCING AND SCHEDULE OF FUNDING

Contact: Sam Kaur, Revenue and Grants • (714) 560-5889

Revenue Forecast and Collection

OCTA contracts with three universities (Chapman University; California State University, Fullerton; and University of California, Los Angeles) to provide a long-range forecast of taxable sales to forecast M2 revenues for purposes of planning projects and program expenditures.

In the past, OCTA averaged the three university taxable sales projections to develop a long-range forecast of M2 taxable sales. On March 28, 2016, the Board approved a new sales tax forecast methodology as part of the FY 2016-17 budget development process. This methodology includes a more conservative approach by utilizing the MuniServices, LLC forecast for the first five years and the three-university average for the remaining years.



Revenue forecast information is updated quarterly based on the actual revenues received for the previous quarter. As required by law, OCTA pays the California Department of Tax and Fee Administration a fee to collect the sales tax. The M2 Ordinance estimated this fee to be 1.5 percent of the revenues collected over the life of the program.

Current Forecast

Original projections in 2005 during the development of M2 estimated total nominal M2 sales tax collections at \$24.3 billion. OCTA received final sales tax receipts for FY 2021-22 in August 2022 and presented the 2022 M2 sales tax forecast update to the Board on September 26, 2022. The current revised total nominal sales tax collections over the life of M2 is estimated to be \$15 billion, which represents a year-over-year increase of \$1.8 billion in forecasted sales tax when compared to last year's forecast.

The increase provides a positive outlook on the M2 Program. While the economy continues to improve, there are other variables that must be continuously monitored including COVID-19 variants, gas prices, inflation, interest rates, supply chains, a potential recession, and the impacts from the Ukraine war. Staff will continue to monitor the short- and long-term impacts of these variables on M2 sales tax revenues.

Based on sales tax forecast information provided by MuniServices, LLC, the budgeted growth rate is 3.9 percent for FY 2022-23. The proposed budget rate is 2.6 percent for FY 2023-24. The next updated forecast is anticipated to be presented to the Board in fall 2023.



Revenues: Sales taxes Other agencies' share of Measure M2 costs: Project related Non-project related Interest: Operating:	\$	79,352	\$	(A)		(B)
Sales taxes Other agencies' share of Measure M2 costs: Project related Non-project related Interest: Operating:	\$	79,352	\$			
Other agencies' share of Measure M2 costs: Project related Non-project related Interest: Operating:	Φ	79,352		202 770	¢.	2 904 712
Project related Non-project related Interest: Operating:			Ψ	302,779	\$	3,804,712
Non-project related Interest: Operating:		19,517		35,728		826,291
Interest: Operating:		-		-		454
Project related		402		786		4,286
Non-project related		3,049		7,469		77,537
Bond proceeds		2,876		2,876		90,095
Debt service		273		439		1,525
Commercial paper		-		-		395
Capital grants		-		-		-
Right-of-way leases		19		108		1,592
Proceeds on sale of assets held for resale		_		_		13,428
Donated assets held for resale						10,120
Project related		-		_		2,071
Non-project related		-		-		· -
Miscellaneous:						
Project related		-		-		331
Non-project related			_			129
Total revenues		105,488		350,185		4,822,846
Evenenditures						
Expenditures: Supplies and services:						
Sales tax administration fees		839		2,518		37,898
Professional services:				_,		,
Project related		10,540		25,138		512,958
Non-project related		470		1,101		37,152
Administration costs:						
Project related		2,811		8,433		113,678
Non-project related: Salaries and Benefits		4.000		2 205		20.000
Other		1,068 1,663		3,205 4,988		38,822 65,588
Other:		1,000		4,500		00,000
Project related		123		170		6,010
Non-project related		7		37		5,326
Payments to local agencies:						
Project related		29,796		62,141		1,295,590
Non-project related		-		-		-
Capital outlay:						
Project related		51,517		110,505		2,087,755
Non-project related		-		-		32
Debt service: Principal payments on long-term debt		19,935		19,935		95,485
Interest on long-term debt and		19,933		19,933		93,403
commercial paper		17,474		34,949		319,576
		136,243		273,120		4,615,870
Total expenditures		130,243	_	273,120	_	4,015,670
Excess (deficiency) of revenues		(30.755)		77.065		206.976
over (under) expenditures		(30,733)	_	77,003		200,970
Other financing sources (uses):						
Transfers out:		(40,000)		(24 502)		(477.500)
Project related		(10,690)		(31,593)		(477,509)
Non-project related Transfers in:		-		-		-
Project related		1,780		5,332		342,000
Non-project related		-		-		-
Bond proceeds		-		_		804,625
Payment to refunded bond escrow agent		<u> </u>		-		(45,062)
Total other financing sources (uses)		(8,910)		(26,261)		624,054
Evene (deficiency) of revenue						
Excess (deficiency) of revenues over (under) expenditures						
and other sources (uses)	\$	(39,665)	\$	50,804	\$	831,030
23 01101 0041000 (4000)	<u> </u>	(00,000)	Ψ	23,00-7	Ψ	551,000



(\$ in thousands)		larter Ended ar 31, 2023 (actual)	-	ear to Date lar 31, 2023 (actual)		Period from Inception through Mar 31, 2023 (actual)	1	Period from April 1, 2023 through March 31, 2041 (forecast)		Total
-				(C.1)		(D.1)		(E.1)		(F.1)
Revenues: Sales taxes	\$	79,352	\$	302,779	\$	3,804,712	\$	11,204,625	\$	15,009,337
Operating interest	φ	3,049	φ	7,469	φ	77,537	φ	434,765	φ	512,302
Subtotal		82.401		310.248		3,882,249		11.639.390	_	15,521,639
		02,101		010,210	_		_	11,000,000	_	
Other agencies share of M2 costs		-		-		454		-		454
Miscellaneous		-		-	_	129		-	_	129
Total revenues		82,401		310,248		3,882,832		11,639,390		15,522,222
Administrative expenditures:										
Sales tax administration fees		839		2,518		37,898		98,711		136,609
Professional services		470		1,101		33,377		98,973		132,350
Administration costs:										
Salaries and Benefits		1,068		3,205		38,822		114,285		153,107
Other		1,663		4,988		65,588		192,265		257,853
Other		7		37		2,306		6,915		9,221
Capital outlay		-		-		32		-		32
Environmental cleanup		580		806		48,766		224,057		272,823
Total expenditures		4,627		12,655		226,789		735,206	_	961,995
Net revenues	\$	77,774	\$	297,593	\$	3,656,043	\$	10,904,184	\$	14,560,227
				(C.2)		(D.2)		(E.2)		(F.2)
Bond revenues:										
Proceeds from issuance of bonds	\$	-	\$	-	\$	804,625	\$	-	\$	804,625
Interest revenue from bond proceeds		2,876		2,876		90,095		67,796		157,891
Interest revenue from debt service funds		273		439		1,525		2,828		4,353
Interest revenue from commercial paper		-		-		395				395
Total bond revenues		3,149		3,315		896,640		70,624		967,264
Financing expenditures and uses:										
Professional services		-		-		3,775		-		3,775
Payment to refunded bond escrow		-		-		45,062		-		45,062
Bond debt principal		19,935		19,935		95,485		595,219		690,704
Bond debt and other interest expense		17,474		34,949		319,576		374,840		694,416
Other				-		3,020				3,020
Total financing expenditures and uses		37,409		54,884	_	466,918		970,059	_	1,436,977
Net bond revenues (debt service)	\$	(34,260)	\$	(51,569)	\$	429,722	\$	(899,435)	\$	(469,713)



Project	Description (G)	M	al Net Revenues Inception to larch 31, 2041 tual) + (forecast)		Net Revenues Inception to Mar 31, 2023 (actual)
	(\$ in thousands)		(11)		(1)
	Freeways (43% of Ne	et Reve	enues)		
Α	I-5 Santa Ana Freeway Interchange Improvements	\$	573,893	\$	144,103
В	I-5 Santa Ana/SR-55 to El Toro		366,559		92,042
С	I-5 San Diego/South of El Toro		765,598		192,240
D	I-5 Santa Ana/San Diego Interchange Upgrades		315,031		79,104
E	SR-22 Garden Grove Freeway Access Improvement	ts	146,526		36,792
F	SR-55 Costa Mesa Freeway Improvements		446,904		112,217
G	SR-57 Orange Freeway Improvements		315,885		79,318
Н	SR-91 Improvements from I-5 to SR-57		170,947		42,924
1	SR-91 Improvements from SR-57 to SR-55		508,567		127,700
J	SR-91 Improvements from SR-55 to County Line		430,054		107,986
K	I-405 Improvements between I-605 to SR-55		1,309,941		328,924
L	I-405 Improvements between SR-55 to I-5		390,369		98,021
M	I-605 Freeway Access Improvements		24,421		6,132
N	All Freeway Service Patrol		183,157		45,990
	Freeway Mitigation		313,045		78,605
	Subtotal Projects		6,260,897		1,572,098
	Net (Bond Revenue)/Debt Service				
	Total Freeways %	\$	6,260,897	\$	1,572,098
	Street and Roads Projects (32	2% of I	Net Revenues)		
0	Regional Capacity Program	\$	1 456 041	¢	365,609
P	Regional Capacity Program Regional Traffic Signal Synchronization Program	Φ	1,456,041 582,391	\$	365,609 146,237
=	• • • • • • • • • • • • • • • • • • • •		•		·
Q	Local Fair Share Program		2,620,841		658,088
	Subtotal Projects Net (Bond Revenue)/Debt Service		4,659,273 -		1,169,934 <u>-</u>
	Total Street and Roads Projects	\$	4,659,273	\$	1,169,934



Expenditures Inception to Mar 31, 2023 (actual)	 Reimbursements Inception to Mar 31, 2023 (actual) (K)	(J) - (K) = (L) Net M2 Cost Inception to Mar 31, 2023 (actual)
\$ 10,913 24,944 332,488 2,838 5 70,576 53,030 34,960 50,573 18,362 1,373,770 9,209 5,432 6,322 59,975	\$ 8,786 15,450 52,705 527 - 40,147 12,762 824 47,718 16,833 292,729 6,954 16 - 5,132	\$ 2,127 9,494 279,783 2,311 5 30,429 40,268 34,136 2,855 1,529 1,081,041 2,255 5,416 6,322 54,843
2,053,397 160,863	 500,583	1,552,814 160,863
\$ 2,214,260	\$ 500,583	\$ 1,713,677 49.1%
\$ 805,157 103,137 641,122 1,549,416	\$ 507,884 17,459 77 525,420	\$ 297,273 85,678 641,045 1,023,996
\$ 47,133 1,596,549	\$ 525,420	\$ 47,133 1,071,129 30.7%



Project	Description (G) (\$ in thousands) Transit Projects (25% of	Total Net Revenues Inception to March 31, 2041 (actual) + (forecast) (H) 6 of Net Revenues)			et Revenues Inception to Mar 31, 2023 (actual)
R S T U V W	High Frequency Metrolink Service Transit Extensions to Metrolink Metrolink Gateways Expand Mobility Choices for Seniors and Persons with Disabilities Community Based Transit/Circulators Safe Transit Stops Subtotal Projects	\$	1,452,167 1,285,331 74,421 504,878 291,127 32,133 3,640,057	\$	352,048 322,744 37,042 121,007 73,101 8,069
	Net (Bond Revenue)/Debt Service Total Transit Projects %	\$	3,640,057	\$	914,011
	Environmental Cleanup	(2% of F	Revenues)		
X	Clean Up Highway and Street Runoff that Pollutes Beaches Net (Bond Revenue)/Debt Service	\$	310,433	\$	77,645
	Total Environmental Cleanup	\$	310,433	\$	77,645
	Taxpayer Safeguard	Is and A	Audits		
	Collect Sales Taxes (1.5% of Sales Taxes)	\$	225,140	\$	57,071
	Oversight and Annual Audits (1% of Revenues) %	\$	155,216	\$	38,822



				(J) - (K) = (L)
	Expenditures	F	Reimbursements	1	Net M2 Cost
	Inception to		Inception to		Inception to
	Mar 31, 2023		Mar 31, 2023	N	<i>M</i> ar 31, 2023
	(actual)		(actual)		(actual)
	(J)		(K)		(L)
\$	431,999	\$	98,927	\$	333,072
	175,527		2,133		173,394
	98,220		60,956		37,264
	117,918		88		117,830
	17,084		1,538		15,546
_	1,173	_	26		1,147
	841,921		163,668		678,253
	26,360		-		26,360
		_			
\$	868,281	\$	163,668	\$	704,613
					20.2%
\$	48,766	\$	311	\$	48,455
Ψ	40,700	Ψ	311	Ψ	40,433
			-		-
\$	48,766	\$	311	\$	48,455
					1.2%
\$	37,898	\$	-	\$	37,898
	· · · · · · · · · · · · · · · · · · ·				1.0%
\$	38,822	\$	(0)	\$	38,822
-7	,		(0)	<u> </u>	1.0%



M2 Funds							
ENTITY	3RD QUARTER FY 2022-23	FUNDS TO DATE					
ALISO VIEJO	\$299,235	\$7,918,682					
ANAHEIM	\$2,567,142	\$66,420,702					
BREA	\$430,003	\$11,370,420					
BUENA PARK	\$684,278	\$17,700,723					
COSTA MESA	\$1,126,279	\$29,079,424					
CYPRESS	\$387,485	\$10,463,448					
DANA POINT	\$257,286	\$6,669,491					
FOUNTAIN VALLEY	\$473,122	\$12,346,682					
FULLERTON	\$1,012,863	\$25,994,003					
GARDEN GROVE	\$1,130,640	\$29,686,099					
HUNTINGTON BEACH	\$1,489,014	\$38,849,883					
IRVINE	\$2,320,253	\$55,221,644					
LAGUNA BEACH	\$190,095	\$5,039,609					
LAGUNA HILLS	\$254,171	\$6,759,225					
LAGUNA NIGUEL	\$500,738	\$13,253,679					
LAGUNA WOODS	\$101,137	\$2,540,770					
LA HABRA	\$408,353	\$10,567,692					
LAKE FOREST	\$628,162	\$15,939,363					



M2 Funds							
ENTITY	3RD QUARTER	ELINIDS TO DATE					
ENTITY	FY 2022-23	FUNDS TO DATE					
LA PALMA	\$106,523	\$3,136,181					
LOS ALAMITOS	\$98,635	\$2,582,983					
MISSION VIEJO	\$683,123	\$18,471,126					
NEWPORT BEACH	\$823,667	\$21,889,643					
ORANGE	\$1,263,996	\$33,004,853					
PLACENTIA	\$366,632	\$9,231,849					
RANCHO SANTA MARGARITA	\$318,834	\$8,435,783					
SAN CLEMENTE	\$440,891	\$11,317,117					
SAN JUAN CAPISTRANO	\$294,832	\$7,595,117					
SANTA ANA	\$2,025,553	\$55,247,007					
SEAL BEACH	\$181,415	\$4,914,587					
STANTON	\$228,848	\$5,965,271					
TUSTIN	\$705,911	\$17,987,803					
VILLA PARK	\$39,800	\$1,040,184					
WESTMINSTER	\$634,493	\$16,972,440					
YORBA LINDA	\$460,836	\$12,047,672					
COUNTY UNINCORPORATED	\$1,878,300	\$40,586,493					
TOTAL M2 FUNDS	\$24,812,544	\$636,247,647					



Green = Forecast milestone meets or exceeds plan


Yellow = Forecast milestone is one to three months later than plan

Red = Forecast milestone is over three months later than plan

Non-bolded = Planned/Baseline

	Cost		edule			
Capital Projects	Baseline/Forecast	Plan/Forecast Complete Complete Complete				
	(millions)	Environmental	Complete Design	Award Contract	Complete	
Freeway Projects:						
I-5, SR-55 to SR-57	\$38.1	Jun-13	Mar-17	Dec-17	Apr-21	
Project A	\$38.9	Apr-15	Jun-17	Nov-18	Jan-21	
I-5, I-405 to Yale Avenue	\$230.5	Aug-18	May-24	Feb-26	Sep-29	
Project B	\$230.5	Jan-20	May-24	Feb-26	Sep-29	
I-5, Yale Avenue to SR-55	\$200.4	Aug-18	Feb-25	Mar-26	Sep-29	
Project B Cost/Schedule Risk	\$200.4	Jan-20	Jan-24	Mar-26	Sep-29	
I-5, Avenida Pico to Vista Hermosa	\$113.0	Dec-11	Oct-13	Dec-14	Aug-18	
Project C & D	\$83.6	Oct-11	Oct-13	Dec-14	Aug-18	
I-5, Avenida Vista Hermosa to Pacific Coast Highway	\$75.6	Dec-11	Feb-13	Dec-13	Mar-17	
Project C	\$75.3	Oct-11	May-13	Jun-14	Jul-17	
I-5, Pacific Coast Highway to San Juan Creek Road	\$70.7	Dec-11	Jan-13	Oct-13	Sep-16	
Project C	\$74.3	Oct-11	Jan-13	Dec-13	Jul-18	
I-5, SR-73 to Oso Parkway	\$151.9	Jun-14	Jan-18	Dec-18	Apr-25	
Project C & D	\$195.8	May-14	Aug-18	Dec-19	Sep-24	
I-5, Oso Parkway to Alicia Parkway	\$196.2	Jun-14	Jun-17	Jun-18	Nov-23	
Project C & D	\$203.1	May-14	Dec-17	Mar-19	Sep-24	
I-5, Alicia Parkway to El Toro Road	\$133.6	Jun-14	Jun-18	May-19	Oct-24	
Project C	\$165.9	May-14	May-19	Sep-20	Oct-24	
I-5, SR-73 to El Toro Road (Landscape)	TBD	N/A	TBD	TBD	TBD	
Project C	\$12.4	N/A	Nov-24	Jul-25	Feb-27	
I-5, El Toro Road Interchange	TBD	Nov-19	TBD	TBD	TBD	
Project D Cost/Schedule Risk	TBD	Jan-25	TBD	TBD	TBD	

^{*}Status through March 2023. For detailed project information, please refer to the individual project section within this report.



Green = Forecast milestone meets or exceeds plan

Yellow = Forecast milestone is one to three months later than plan

Red = Forecast milestone is over three months later than plan

Non-bolded = Planned/Baseline

	Cost Baseline/Forecast			edule	
Capital Projects	baseline/Forecast	Complete	Complete	orecast	Complete
	(millions)	Environmental	Design	Award Contract	Construction
I-5, Ortega Highway Interchange	\$90.9	Jun-09	Nov-11	Aug-12	Sep-15
Project D	\$79.8	Jun-09	Dec-11	Aug-12	Jan-16
I-5, Ortega Highway Interchange (Landscape)	N/A	N/A	N/A	N/A	N/A
Project D	N/A	N/A	Oct-14	Sep-15	Sep-16
SR-55, I-405 to I-5	\$410.9	Nov-13	Apr-20	May-22	Feb-27
Project F Cost/Schedule Risk	\$505.7	Aug-17	Apr-20	May-22	Feb-27
SR-55, I-5 to SR-91	\$131.3	Jan-20	Jul-25	Jul-26	Oct-29
Project F	\$131.3	Mar-20	Jul-25	Jul-26	Oct-29
SR-57 (NB), Orangewood Avenue to Katella Avenue	\$71.8	Dec-18	TBD	TBD	TBD
Project G	\$71.8	Mar-19	Jul-24	Jul-25	Feb-28
SR-57 (NB), Katella Avenue to Lincoln Avenue	\$78.7	Jul-09	Nov-10	Aug-11	Sep-14
Project G	\$38.0	Nov-09	Dec-10	Oct-11	Apr-15
SR-57 (NB), Katella Avenue to Lincoln Avenue (Landscape)	N/A	N/A	N/A	N/A	N/A
Project G	N/A	N/A	Jul-10	Sep-17	Jun-18
SR-57 (NB), Orangethorpe Avenue to Yorba Linda Boulevard	\$80.2	Dec-07	Dec-09	Oct-10	May-14
Project G	\$52.3	Dec-07	Jul-09	Oct-10	Nov-14
SR-57 (NB), Yorba Linda Boulevard to Lambert Road	\$79.3	Dec-07	Dec-09	Oct-10	Sep-14
Project G	\$54.1	Dec-07	Jul-09	Oct-10	May-14
SR-57 (NB), Orangethorpe Avenue to Lambert Road (Landscape)	N/A	N/A	N/A	N/A	N/A
Project G	N/A	N/A	Aug-17	Feb-18	Apr-19
SR-57 (NB), Lambert Road to Tonner Canyon Road	TBD	TBD	TBD	TBD	TBD
Project G Status through March 2023. For detailed project information	TBD	May-28	TBD	TBD	TBD

^{*}Status through March 2023. For detailed project information, please refer to the individual project section within this report.



Green = Forecast milestone meets or exceeds plan

Yellow = Forecast milestone is one to three months later than plan Red = Forecast milestone is over three months later than plan

Non-bolded = Planned/Baseline

	Cost Baseline/Forecast	Schedule Plan/Forecast				
Capital Projects	Complete (millions) Environmental		Complete Design	Award Contract	Complete Construction	
SR-91 (WB), I-5 to SR-57	\$78.1	Apr-10	Feb-12	Nov-12	Apr-16	
Project H	\$59.2	Jun-10	Apr-12	Jan-13	Jun-16	
SR-91 (WB), I-5 to SR-57 (Landscape)	N/A	N/A	N/A	N/A	N/A	
Project H	N/A	N/A	Aug-16	Mar-17	Nov-17	
SR-91, SR-55 to Lakeview Avenue (Segment 1)	\$100.9	Oct-18	Jan-23	Feb-24	Sep-27	
Project I	\$100.9	Jun-20	Mar-23	Mar-24	Nov-27	
SR-91, La Palma Avenue to SR-55 (Segment 2)	\$208.4	Oct-18	Jul-23	Jul-24	Mar-28	
Project I	\$208.4	Jun-20	Jun-24	Sep-25	Sep-29	
SR-91, Acacia Street to La Palma Ave (Segment 3)	\$116.2	Oct-18	Apr-24	Apr-25	Sep-28	
Project I	\$116.2	Jun-20	Aug-24	Dec-25	Jun-29	
SR-91 (WB), Tustin Interchange to SR-55	\$49.9	Jul-11	Mar-13	Oct-13	Jul-16	
Project I	\$42.5	May-11	Feb-13	Oct-13	Jul-16	
SR-91, SR-55 to SR-241	\$128.4	Jul-09	Jan-11	Sep-11	Dec-12	
Project J	\$79.7	Apr-09	Aug-10	May-11	Mar-13	
SR-91, SR-55 to SR-241 (Landscape)	N/A	N/A	N/A	N/A	N/A	
Project J	N/A	N/A	Feb-13	Oct-13	Feb-15	
SR-91 (EB), SR-241 to SR-71	\$104.5	Dec-07	Dec-08	Jul-09	Nov-10	
Project J	\$57.8	Dec-07	Dec-08	Aug-09	Jan-11	
I-405, SR-73 to I-605 (Design-Build)	\$2,080.2	Mar-13	Nov-15	Nov-16	Feb-24	
Project K	\$2,080.2	May-15	Nov-15	Nov-16	Feb-24	
I-405, I-5 to SR-55	TBD	Jul-18	TBD	TBD	TBD	
Project L	TBD	Aug-18	TBD	TBD	TBD	

^{*}Status through March 2023. For detailed project information, please refer to the individual project section within this report.

Green = Forecast milestone meets or exceeds plan

Yellow = Forecast milestone is one to three months later than plan Red = Forecast milestone is over three months later than plan

Non-bolded = Planned/Baseline

	Cost Schedule						
Capital Projects	Baseline/Forecast	1 100000					
Capital Flojects	(millions)	Complete Environmental	Complete Design	Award Contract	Complete Construction		
I-605, Katella Avenue Interchange	\$29.0	Nov-18	Mar-23	Feb-24	Nov-25		
Project M	\$29.0	Oct-18	Jan-23	Nov-24	Jul-26		
Grade Separation Projects:							
Raymond Avenue Railroad Grade Separation	\$77.2	Nov-09	Aug-12	May-13	Aug-18		
Project O	\$126.2	Nov-09	Dec-12	Feb-14	May-18		
State College Boulevard Railroad Grade Separation (Fullerton)	\$73.6	Jan-11	Aug-12	May-13	May-18		
Project O	\$99.6	Apr-11	Feb-13	Feb-14	Mar-18		
Placentia Avenue Railroad Grade Separation	\$78.2	May-01	Mar-10	Jun-11	Nov-14		
Project O	\$64.5	May-01	Jun-10	Jul-11	Dec-14		
Kraemer Boulevard Railroad Grade Separation	\$70.4	Sep-09	Jul-10	Aug-11	Oct-14		
Project O	\$63.8	Sep-09	Jul-10	Sep-11	Dec-14		
Orangethorpe Avenue Railroad Grade Separation	\$117.4	Sep-09	Dec-11	May-12	Sep-16		
Project O	\$105.9	Sep-09	Oct-11	Jan-13	Oct-16		
Tustin Avenue/Rose Drive Railroad Grade Separation	\$103.0	Sep-09	Dec-11	Aug-12	May-16		
Project O	\$96.6	Sep-09	Jul-11	Feb-13	Oct-16		
Lakeview Avenue Railroad Grade Separation	\$70.2	Sep-09	Oct-11	May-13	Mar-17		
Project O	\$110.7	Sep-09	Jan-13	Nov-13	Jun-17		
Rail and Station Projects:							
Sand Canyon Avenue Railroad Grade Separation	\$55.6	Sep-03	Jul-10	Feb-11	May-14		
Project R	\$61.9	Sep-03	Jul-10	Feb-11	Jan-16		

^{*}Status through March 2023. For detailed project information, please refer to the individual project section within this report.



Green = Forecast milestone meets or exceeds plan

Yellow = Forecast milestone is one to three months later than plan

Red = Forecast milestone is over three months later than plan

Non-bolded = Planned/Baseline

Capital Projects	Cost Baseline/Forecast	Schedule Plan/Forecast			
	(millions)	Complete Environmental	Complete Design	Award Contract	Complete Construction
Rail-Highway Grade Crossing Safety Enhancement	\$94.4	Oct-08	Sep-08	Aug-09	Dec-11
Project R	\$90.4	Oct-08	Sep-08	Aug-09	Dec-11
San Clemente Beach Trail Safety Enhancements	\$6.0	Jul-11	Apr-12	Oct-12	Jan-14
Project R	\$5.0	Jul-11	Jun-12	May-13	Mar-14
Emergency Track Stabilization at MP206.8	N/A	N/A	N/A	N/A	N/A
Project R Cost/Schedule Risk	\$13.7	N/A	N/A	Oct-22	Jun-23
Placentia Metrolink Station and Parking Structure	\$34.8	May-07	Jan-11	TBD	TBD
Project R Cost/Schedule Risk	\$40.1	May-07	Feb-11	TBD	TBD
San Juan Capistrano Passing Siding	\$25.3	Jan-13	May-16	Dec-16	Feb-21
	\$33.2	Mar-14	Aug-18	Mar-19	Nov-20
Anaheim Canyon Station	\$27.9	Dec-16	May-19	Nov-19	Jan-23
	\$34.2	Jun-17	Oct-20	Mar-21	Jan-23
Orange Station Parking Expansion	\$33.2	Dec-12	Apr-13	Nov-16	Feb-19
	\$30.9	May-16	Apr-16	Jun-17	Feb-19
Fullerton Transportation Center - Elevator Upgrades	\$3.5	N/A	Dec-13	Sep-14	Mar-17
	\$4.2	N/A	Dec-13	Apr-15	May-19
Laguna Niguel/Mission Viejo Station ADA Ramps	\$3.5	Jan-14	Aug-14	Jan-15	Apr-17
	\$5.2	Feb-14	Jul-15	Oct-15	Sep-17
Anaheim Regional Transportation Intermodal Center	\$227.4	Feb-11	Feb-12	Jul-12	Nov-14
Project R & T	\$232.2	Feb-12	May-12	Sep-12	Dec-14
OC Streetcar	\$595.8	Mar-12	Sep-17	Aug-18	Nov-24
Project S Cost/Schedule Risk	\$595.8	Mar-15	Nov-17	Sep-18	Nov-24

^{*}Status through March 2023. For detailed project information, please refer to the individual project section within this report.

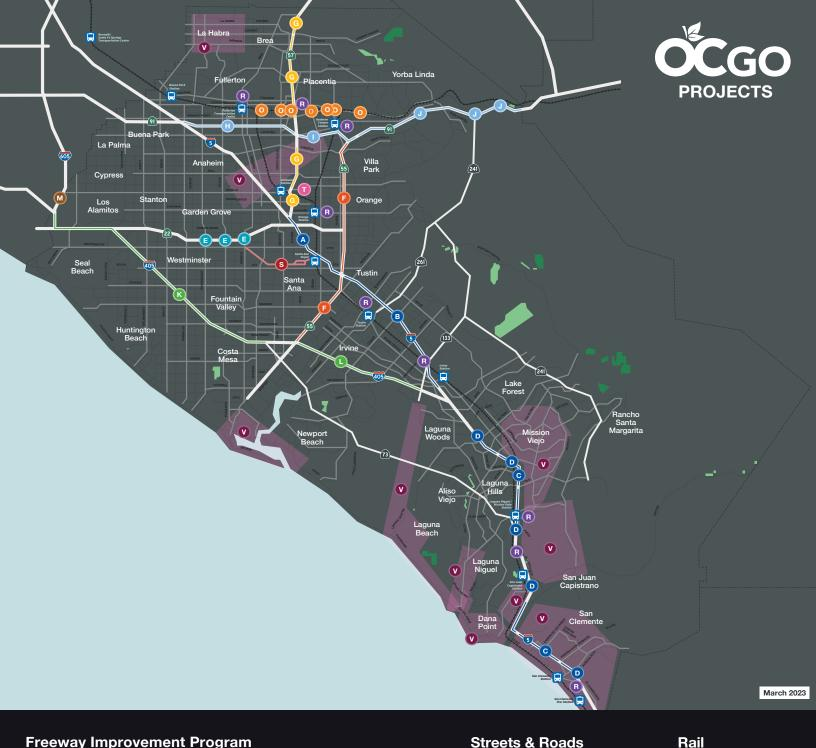




Americans with Disabilities Act	ADA
Anaheim Regional Transportation Intermodal Center	ARTIC
Annual Eligibility Review	AER
Board of Directors	Board
BNSF Railway Company	BNSF
California Department of Transportation	Caltrans
Capital Action Plan	CAP
Comprehensive Transportation Funding Program	CTFP
Conservation Properties	Preserves
Construction and Maintenance	C&M
Coronavirus	COVID-19
Cost Estimate Review	CER
Early Action Plan	EAP
Environmental Cleanup Allocation Committee	ECAC
Environmental Cleanup Program	ECP
Environmental Document	ED
Environmental Mitigation Program	EMP
Environmental Oversight Committee	EOC
Federal Highway Administration	FHWA
Federal Transit Administration	FTA
Finance and Administration	F&A
Fire Management Plan	FMP
First Article Inspection	FAI
Fiscal Year	FY
Freeway Service Patrol	FSP
Full Funding Grant Agreement	FFGA
High Occupancy Vehicle	HOV
Interstate 5	I-5
Interstate 15	I-15
Interstate 405	I-405
Interstate 605	I-605
Local Fair Share	LFS
Los Angeles County Metropolitan Transportation Authority	LA Metro
Maintenance and Storage Facility	MSF
Measure M2 or Renewed Measure M	M2
Metrolink Service Expansion Program	MSEP
Notice to Proceed	NII D
Next 10 Delivery Plan	NTP Next 10 Plan



Natural Community Conservation Plan/Habitat Conservation Plan	Conservation Plan		
Operation and Maintenance	O&M		
Orange County Flood Control District	OCFCD		
Orange County Transportation Authority	OCTA		
Orange County Unified Transportation Trust	OCUTT		
Ordinance No. 3	M2 Ordinance		
Pacific Coast Highway	PCH		
Plans, Specifications, and Estimates	PS&E		
Program Management Office	PMO		
Project Study Report-Project Development Support	PSR-PDS		
Project Report	PR		
Regional Capacity Program	RCP		
Regional Traffic Signal Synchronization Program	RTSSP		
Request for Proposals	RFP		
Resource Management Plan	RMP		
Right-of-Way	ROW		
Riverside County Transportation Commission	RCTC		
Santa Ana Regional Transportation Center	SARTC		
Senate Bill 1	SB 1		
Senior Mobility Program	SMP		
Senior Non-Emergency Medical Transportation	SNEMT		
Southern California Edison	SCE		
State Route 22	SR-22		
State Route 55	SR-55		
State Route 57	SR-57		
State Route 71	SR-71		
State Route 74	SR-74		
State Route 91	SR-91		
State Route 133	SR-133		
State Route 241	SR-241		
State Transportation Improvement Program	STIP		
Southern California Regional Rail Authority	Metrolink		
Taxpayer Oversight Committee	TOC		
Technical Advisory Committee	TAC		
Technical Steering Committee	TSC		
To Be Determined	TBD		
Transportation Investment Plan	Plan		
United States Army Corps of Engineers	Corps		



Freeway Improvement Program

Interstate 5 (I-5) Projects

- A SR-55 to SR-57
- B I-405 to SR-55
- C SR-73 to El Toro Road
- C Avenida Pico to San Juan Creek Road
- D Highway Interchanges

State Route 22 (SR-22) Projects

E Access Improvements

State Route 55 (SR-55) Projects

- (F) I-405 to I-5
- I-5 to SR-91

State Route 57 (SR-57) Projects

- Northbound, Orangewood Avenue to Katella Avenue
- Northbound, Katella Avenue to Lincoln Avenue
- Northbound, Orangethorpe Avenue to Lambert Road
- G Northbound, Lambert Road to Tonner Canyon Road

State Route 91 (SR-91) Projects

- Westbound, I-5 to SR-57
- R-57 to SR-55
- SR-55 to Riverside County Line

Interstate 405 (I-405) Projects

- K SR-73 to I-605
- 1-5 to SR-55

Interstate 605 (I-605) Projects

M Katella Avenue Interchange Improvements

Freeway Mitigation Program

- Restoration Projects (Part of Projects A-M)
- Acquisition Projects (Part of Projects A-M)

Streets & Roads

- O Grade Separation Program
- Signal Synchronization Project Corridors

Transit Projects

- R Grade Separation and Station Improvement Projects
- S Transit Extensions to Metrolink
- Metrolink Station Conversion to accept Future High-Speed Rail Systems
- Community Based Transit/Circulators

Other Projects Not Shown

Project N:

Project O:
• Regional Capacity Program

Project Q:
Local Fair Share Program

- Project R:

 Grade Crossing & Trail Safety Enhancements

 Metrolink Service Expansion Program

- Project U:
 Senior Mobility Program
- Senior Non-Emergency Medical Transportation Program

Metrolink Rail Line

Metrolink Station

Fare Stabilization Program

Project W:
• Safe Transit Stops

Project X:
• Environmental Cleanup Program